Planning and Environmental Linkages (PEL) Study SR 1002 (Skinners Falls W Road) over Delaware River Skinners Falls Bridge

Damascus Township, Wayne County, Pennsylvania Town of Cochecton, Sullivan County, New York



Prepared For:





PennDOT Engineering District 4-0 NYSDOT Region 9 Prepared By:



April 8, 2024

Table of Contents

-18	able of C	Lontents	l
Li	st of Fig	ures and Tables	iii
Α	ppendic	es	iii
Α	cronyms	s and Abbreviations	iv
E	xecutive	Summary	vi
1	Intro	oduction and Study Background	1
	1.1	Study Area, Location, and Description	1
	1.2	Study Background and Context	2
2	Proje	ect Purpose and Need	10
	2.1	Background	10
	2.2	Purpose	10
	2.3	Needs	10
3	Alter	rnative Development and Evaluation	12
	3.1	Range of Alternatives	12
	3.1.1	No Build	12
	3.1.2	2 Rehabilitation	13
	3.1.3	B Full Replacement	16
4	Envir	ronmental Overview	19
	4.1	Cultural Resources	19
	4.1.1	Aboveground Historic Resources	19
	4.1.2	2 Archaeology	22
	4.1.3	B Consulting Parties	22
	4.2	Natural Resources	23
	4.2.1	Wetlands and Waters	23
	4.2.2	Threatened and Endangered Species	24
	4.2.3	B Habitat	24
	4.3	Parks and Recreation	25
	4.3.1	Scenic Rivers	25
	4.3.2	Scenic Byways	25
	4.3.3	Recreational Areas	26

	4.3	.4	Water Trails	26
	4.4	Soci	oeconomic Resources	27
	4.4	.1	Population, Housing and Environmental Justice	27
	4.4	.2	Commercial and Economic Development	28
	4.4	.3	Community Services and Facilities	29
	4.4	.4	Emergency Services	29
	4.4	.5	Visual Resources	32
5	Alt	ernativ	ves Screening	34
	5.1	1	No Build	34
	5.1	2	Traditional Rehabilitation (4-, 7-, 10-ton) Alternative	35
	5.1	3	Non-SOI Compliant Rehabilitation Alternative	36
	5.1	.4	Full Replacement	36
	5.1	5	Alternatives Screening Summary	39
6	Ago	ency C	oordination and Public Involvement	46
	6.1	Publ	ic Engagement	46
	6.1	1	PEL Study Communications	46
	6.1	2	Project Advisory Committee	49
	6.1	3	Stakeholder Interviews and Meetings	50
	6.1	.4	Public Meetings	52
	6.2	Ageı	ncy Coordination	53
	6.2	.1	Cooperating and Participating Agencies	53
	6.2	2	Agency Coordination Meetings	56
7	Ne	xt Step	os	58
	7.1	Alte	rnatives Recommended for Further Study	58
	7.2	Fund	ding and Grants	61
	7.3	Con	clusion	63
8	Ref	ferenc	es	64

List of Figures and Tables

Figure 1: Project Study Area Map

Figure 2: Aerial Map Figure 3: Bridge Photo

Figure 4: Basic Truss Components Figure 5: Structural Components

Figure 6: General Bridge Components, Elevation View Figure 7: General Bridge Components, Section View

Figure 8: Roadway Geometry Figure 9: Proposed Alignments

Figure 10: Social and Cultural/Economic Map Figure 11: Environmental Resource Map Figure 12: Emergency Services Locations Figure 13: Preliminary Viewshed Map

Figure 14: Proposed Alignments

Figure 15: Alignments for Further Study

Figure 16: PennDOT Webpage

Figure 17: Public Involvement Timeline Figure 18: Public Input Comparison

Table ES-1: Range of Alternatives

Table 1: Previous Rehabilitation and Repair Summary

Table 2: PA Environmental Justice Populations

Table 3: NY Environmental Justice Populations
Table 4: Emergency Services Proximity

Table 5: Alignment Benefits and Disadvantages

Table 6: Alternatives Matrix

Table 7: PAC Coordination Points

Table 8: Agencies Invited to be Cooperating Agencies Table 9: Agencies Invited to be Participating Agencies

Table 10: Agency Coordination Meetings

Table 11: Alternatives Recommended for Further Study

Table 12: Resource Considerations

Table 13: Potential Federal and State Funding Programs

Appendices

Appendix A: PEL Questionnaire Responses

Appendix B: Glossary

Appendix C: Final Purpose and Need Document

Appendix D: Legislative Process

Appendix E: Conceptual Alignment Impact Tables

Acronyms and Abbreviations

ACS American Community Survey

BCA Benefit-Cost Analysis

CMP Corridor Management Plan

COUP Conference of Upper Delaware Townships

CRIGIS Cultural Resources Geographic Information System

EJ Environmental Justice

FHWA Federal Highway Administration

HBRA Historic Bridge Rehabilitation Analysis

JIBC New York-Pennsylvania Joint Interstate Bridge Commission

JIBC Agreement Joint Interstate Bridge Commission Agreement

NEPA National Environmental Policy Act

NHPA National Historic Preservation Act

NPS National Park Service

NRHP National Register of Historic Places

NWI National Wetlands Inventory

NY New York

NYSDOT New York State Department of Transportation

NY SHPO New York State Historic Preservation Office

NYSDEC New York State Department of Environmental Conservation

PA Pennsylvania

PA-SHARE Pennsylvania's Historic and Archaeological Resource Exchange

PA SHPO Pennsylvania State Historic Preservation Office

PEL Planning and Environmental Linkages

PennDOT Pennsylvania Department of Transportation

PFBC Pennsylvania Fish and Boat Commission

PHMC Pennsylvania Historical and Museum Commission

RD River District

River Management Plan Final River Management Plan: Upper Delaware Scenic and Recreational

River

SOI Secretary of the Interior

SOI Standards The Secretary of the Interior's Standards for Rehabilitation

SR State Route

STIP State Transportation Improvement Program

TIP Transportation Improvement Program

UNT Unnamed Tributary

USACE U.S. Army Corps of Engineers

USFWS U.S. Fish and Wildlife Service

WSRA Wild and Scenic Rivers Act

Executive Summary

The Pennsylvania Department of Transportation (PennDOT), in cooperation with the Federal Highway Administration (FHWA) and New York State Department of Transportation (NYSDOT), initiated a Planning and Environmental Linkages (PEL) study for Pennsylvania State Route 1002¹ over the Delaware River (Skinners Falls Bridge) in Damascus Township, Wayne County, Pennsylvania, and the Town of Cochecton, Sullivan County, New York.

A PEL study is a planning level document that allows for the development and screening of alternatives and a preliminary evaluation of environmental impacts to assist in informing the National Environmental Policy Act (NEPA) phase.

The existing Skinners Falls Bridge is a single-lane, 466-foot 6-inch, two-span, Baltimore through truss bridge, which was constructed in 1901 and 1902 and is owned by the New York-Pennsylvania Joint Interstate Bridge Commission (JIBC). Multiple rehabilitation projects and emergency repairs have taken place since 1902. The bridge was closed to all traffic, including pedestrians, in October 2019 due to safety concerns. Bridge inspections done at the time identified extensive timber deck and lateral truss deterioration. At that time, PennDOT initiated the PEL study for a more holistic evaluation of the bridge condition, existing situation, and constraints.

Milanville, which is located in Pennsylvania on the western side of the project area, is a small rural village consisting of homes and a general store. Several business, including a campground and bed and breakfast, are located on the eastern shore of the Delaware River in New York. The Skinners Falls Bridge is significant to the community and the Upper Delaware Region. The bridge is listed on the National Register of Historic Places (NRHP) and is a contributing resource to the NRHP-listed Milanville Historic District (in Pennsylvania). It is also within the Upper Delaware Scenic and Recreational River United States National Park Service (NPS) unit.

The purpose and need for the project were developed in 2021 and finalized in 2022 in coordination with agency, stakeholder, and public input. The purpose of the project is to provide a safe and efficient crossing of the Delaware River at Skinners Falls for cars, trucks, trailers, emergency response vehicles, bicyclists, and pedestrians. Four transportation needs were also identified: the lack of efficient access for residents, businesses, and recreational users; the negative impact on emergency river rescues; delays in fire and emergency response times; and the lack of adequate accommodations for pedestrians, bicyclists, and recreational users.

A range of alternatives, described in **Table ES-1**, were developed based on concept-level engineering and screened for impacts to natural, socioeconomic, and cultural resources.

¹ Pennsylvania State Route 1002 is named Milanville Road on the Pennsylvania side. On the New York side it is named Skinners Falls W Road.

Conceptual estimates were developed to better understand the total cost of each alternative, including the construction, lifecycle, and maintenance costs. As part of the alternatives screening, a Phase 1 Historic Bridge Rehabilitation Analysis (HBRA) was completed to evaluate the potential for rehabilitation compliant with The Secretary of the Interior's Standards for Rehabilitation (SOI Standards). The alternatives screening analysis included the No Build Do Nothing, Removal/Demolition, and Removal/Relocation and Reuse alternatives; Traditional Rehabilitation and Non-SOI Compliant Rehabilitation alternatives; as well as on-alignment and off-alignment Full Replacement bridge alternatives.

Table ES-1: Range of Alternatives

Proposed Alternative	Description		
No Build Do Nothing	No permanent or maintenance work. Bridge eventually fails.		
Removal/	Demolish and scrap bridge, dead-end PA/NY approaches.		
Demolition			
Removal/Relocation	Disassemble and dead-end PA/NY approaches. Bridge is available for		
and Reuse	adaptive reuse (does not include restoration or relocation).		
Traditional	SOI-compliant rehabilitation. Retain current bridge width. Signalize		
Rehabilitation to	on both ends. Add a dry hydrant adjacent to the bridge.		
4,7,10 tons			
Non-SOI Compliant	Explore retaining some historic materials while providing a bridge		
Rehabilitation	meeting needs.		
	(assume two-span modern steel bridge with truss attached as a		
	decorative element)		
Full Replacement	Initial screening included offline, online, or immediately adjacent		
	replacement. Bridge carries full loads. Accommodates pedestrians		
	and cyclists. Potentially addresses geometric and sight distance		
	deficiencies.		

As a result of the alternatives analysis and thorough coordination with the agencies and stakeholders, the offline replacement alternatives were recommended for dismissal. The replacement alternatives online or immediately adjacent to the bridge were recommended for further study, along with each of the no build and rehabilitation alternatives.

Since funding for transportation projects in this region of Pennsylvania and New York is limited, the PEL study included an examination of available funding sources. A review of available grant funding was completed; however, the low traffic volumes on the Skinners Falls Bridge would affect the availability of this type of funding. Additional efforts will be required for the planning and programming of both federal and state funds to advance further studies associated with the alternatives identified in this PEL study. The FHWA PEL Questionnaire Responses are included as **Appendix A**.

1 Introduction and Study Background

1.1 Study Area, Location, and Description

Pennsylvania State Route (SR) 1002 (Skinners Falls W Road) over the Delaware River (Skinners Falls Bridge) is a single-lane, two-span, Baltimore through truss bridge connecting Wayne County, PA, on the west and Sullivan County, NY, on the east (Figure 1). Skinners Falls Bridge is one of several crossings over the Delaware River in this region. The Cochecton-Damascus crossing upstream and the Narrowsburg crossing downstream are approximately 6-7 miles from the Skinners Falls Bridge. The study area for the Skinners Falls Bridge project was relatively small because of the presence of these adjacent crossings. The analysis of transportation needs and development of alternatives was focused to the immediate area around the Skinners Falls Bridge.

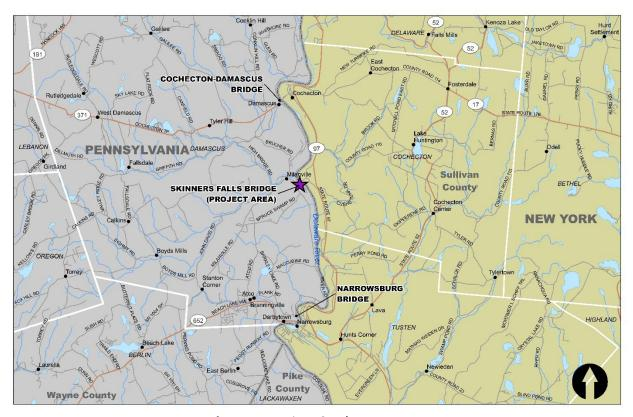


Figure 1: Project Study Area Map.

Within this focused study area, the village of Milanville, Damascus Township, PA, sits on the western shore of the Delaware River. Milanville is a small rural village consisting of homes and a general store (Figure 2). On the eastern shore of the Delaware River, several businesses, including a campground, a river rafting outfitter, and a bed and breakfast, are located immediately adjacent to the river in the Town of Cochecton. This area is a tourist destination for access to the Delaware River and Skinners Falls, which are immediately downstream of the Skinners Falls Bridge. The Skinners Falls Bridge, which provides a connection between the campground and Milanville, is significant to the community and the Upper Delaware Region.

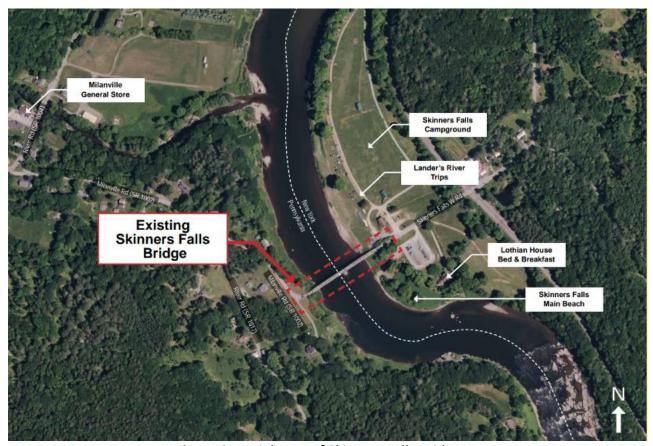


Figure 2: Aerial Map of Skinners Falls Bridge.

The Skinners Falls Bridge has been closed to all traffic since October 2019. The alternate routes for traveling between Milanville and the businesses on the eastern shore are all about 6.6 miles with an approximate travel time of 12 minutes.

1.2 Study Background and Context

PEL Study Overview

The Pennsylvania Department of Transportation (PennDOT) is dedicated to working with the public and federal and state agencies to provide safe and reliable transportation solutions for Pennsylvania. To assist in accomplishing this objective, PennDOT, in cooperation with the Federal Highway Administration (FHWA) and the New York State Department of Transportation (NYSDOT), initiated a Planning and Environmental Linkages (PEL) study for the Skinners Falls Bridge in 2021. The PEL study was conducted in accordance with 23 United States Code 168 and 23 Code of Federal Regulations 450.212, which are federal regulations set out by the FHWA. A glossary of terms can be found in **Appendix B**.

A PEL study is a planning level document that allows for the development and screening of preliminary alternatives and the initial evaluation of environmental impacts and the

recommendation of alternatives to be carried into any potential future project development. As a planning document, the conclusion of the PEL study may not directly lead into future phases. Although costs have been developed as part of this PEL study, they have been generated using concept-level information. At this time, funding to progress a project into future stages of design has not been programmed.

Funding through the Wayne County, Pennsylvania Transportation Improvement Program (TIP) and the New York Region 9 State Transportation Improvement Program (STIP), which include federal and state funds, would need to be programmed for the engineering design and construction of any of the alternatives recommended for further analysis in the PEL study. The programming of funds through the TIP and STIP is a collaborative process among PennDOT, NYSDOT, and Wayne County, PA. Per PennDOT guidance, the purpose of the TIP process is to evaluate transportation priorities with the greatest benefit to planning regions and individual counties. The collaborative planning process results in an updated TIP that is predictable in budget, scope, and schedule, and that provides the Commonwealth of Pennsylvania with a program that is fiscally constrained, environmentally responsible, contextually appropriate, and sustainable by the community.

Joint Interstate Bridge Commission

The Joint Interstate Bridge Commission (JIBC) was established by the State of New York Senate and Assembly through the Act approved May 11, 1916, Chapter 506, Laws of 1916, and the Commonwealth of Pennsylvania General Assembly by the Act approved July 25, 1917, P.L. 1180 (as amended by Act No. 169 approved December 19, 1975). The Joint Interstate Bridge Commission Agreement (JIBC Agreement) was revised on May 25, 1988. The JIBC has acquired and is responsible for 10 bridges between New York and Pennsylvania that span the Upper Delaware River. These bridges are Port Jervis-Matamoras, Pond Eddy, Shohola-Barryville, Narrowsburg, Milanville-Skinners Falls, Cochecton-Damascus, Callicoon, Kellam-Stalker, Lordville-Equinunk, and Hancock. As part of the agreement, each state maintains five bridges, with the costs of such activities paid jointly. Additionally, each state pays for maintenance and improvements along their respective approaches.

As required for the construction, repair or reconstruction of specific bridges, separate agreements may be made under the general JIBC Agreement. These agreements will need to be approved and executed in the same manner as the overall agreement.

Under the JIBC Agreement, the Milanville-Skinners Falls Bridge is maintained by Pennsylvania, and the maintenance and inspection activities have been conducted by PennDOT. As a result, PennDOT is leading the PEL study for the Skinners Falls Bridge in cooperation with NYSDOT.

<u>Upper Delaware Scenic and Recreational River NPS Unit</u>

The entire PEL study area is within the Upper Delaware Scenic and Recreational River unit as designated by the United States National Park Service (NPS). This NPS unit was designated in 1978 and extends from Hancock, NY, south to Mill Rift, PA. The unit encompasses 73.4 miles of the Delaware River, extending from the river to the adjacent ridgetop in both states. Unlike the majority of areas managed by the NPS, nearly all of the land within the Upper Delaware Scenic and Recreational River unit remains privately owned. In 1986, the Conference of Upper Delaware Townships (COUP) and the NPS published the Final River Management Plan. Upper Delaware Scenic and Recreational River (River Management Plan), which established the Upper Delaware Council (UDC) to oversee the implementation of the River Management Plan. The UDC includes representation from both states, the Delaware River Basin Commission, and up to 15 river towns and townships. Any project located within the Upper Delaware Scenic and Recreational River must comply with the Land and Water Use Guidelines, published as a part of the River Management Plan. Furthermore, the UDC reviews all development activities for compliance with those land use regulations and supports the NPS in determining whether the potential development is in substantial conformance with the Land and Water Use Guidelines included in the River Management Plan.

Federal Wild and Scenic River

In addition to the NPS designation, the Upper Delaware River also became a federal Wild and Scenic River in 1978. The federal Wild and Scenic Rivers Act, originally enacted in 1968, seeks to protect certain selected rivers and their immediate environments in their free-flowing condition for the benefit and enjoyment of present and future generations. This designation protects 73.4 miles of the Delaware River from Hancock, NY, to Mill Rift, PA. Under the Wild and Scenic Rivers Act, protection of "Outstandingly Remarkable Values" is required (Figure 3). The Upper Delaware Scenic and Recreational River unit's Outstandingly Remarkable Values consist of culture, ecology, geology, recreation, and scenery. The Skinners Falls Bridge is an element that supports the cultural and scenic Outstandingly Remarkable Values of the Upper Delaware Scenic and Recreational River unit. Projects within the Upper Delaware Scenic and Recreational River unit system must comply with Section 7 of the Wild and Scenic Rivers Act, which is also regulated by the NPS.



Figure 3: Skinners Falls Bridge.

Bridge Terms

Throughout the PEL study, technical bridge terms are used to describe various components of the bridge. The illustrations in **Figure 4** and **Figure 5** come from the PennDOT Truss Maintenance Manual (2015) and are included to assist in identifying bridge components. The components shown, including chords, verticals, and end beams, are also defined collectively as "members." Additionally, **Figure 6** and **Figure 7** are photographs of the existing Skinners Falls Bridge, provided to assist with identifying general bridge components, such as truss, pier, superstructure, running boards, and deck.

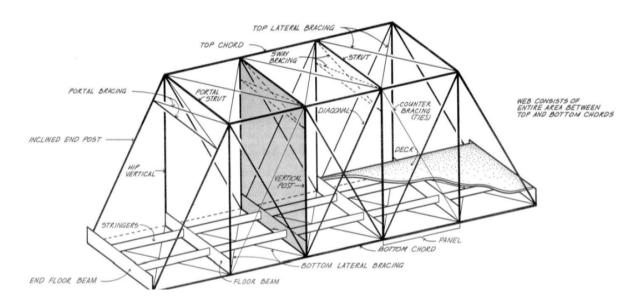


Figure 4: Basic Truss Components (from PennDOT Truss Maintenance Manual, 2015)

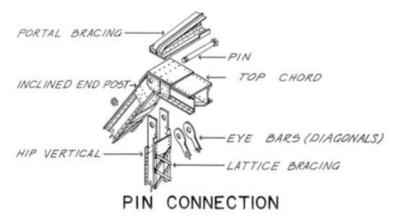


Figure 5: Structural Components (from PennDOT Truss Maintenance Manual, 2015)

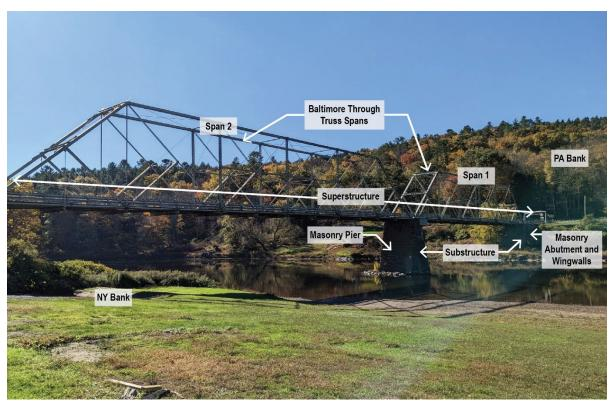


Figure 6: General Bridge Components, Elevation View



Figure 7: General Bridge Components, Section View Looking Eastward

History of Repairs and Rehabilitations

Originally constructed in 1902, the Skinners Falls Bridge is a two-span, 466-foot 6-inch total length, steel, pin-connected Baltimore through truss bridge across the Delaware River. Since its construction, two major rehabilitations in 1974-1975 and 1986 were conducted. While the bridge was originally constructed with a 9-ton² load capacity, it was posted for a 7-ton capacity in 2007 and has been posted for a 4-ton capacity since 2013. The bridge is currently closed to all modes of traffic, rehabilitation would be required to open it for any use. In addition to the major rehabilitations, emergency repairs to the bridge were conducted in 2010, 2012, 2013, and 2016 to address ongoing deterioration of the structure and to reopen the bridge after several short-term bridge closures. **Table 1** provides a summary of the activities performed during each rehabilitation and repair project.

Table 1: Previous Rehabilitation and Repair Summary

Year	Truss Members	Timber	Floor Beams	Stringers	Substructure	Miscellaneous
1974– 1975	•Tightened truss turnbuckle members •Heat shortening •Retrofitted diagonal channel member webs	Deck Replaced	n/a	n/a	Placed rock protectionRepointed masonry	•Reset expansion bearings •Cleaned and painted
1986	•Reinforced top plates near bottom of portal end posts •Heat shortening •Replaced diagonal built-up member bearing plates at 7 locations •Replaced mid- height vertical members •Replaced one-third of decorative bridge railing	Replaced	Strengthened floor beams	Replaced 10 stringers	n/a	 Added guide rail along both sides of bridge deck Cleaned and painted
2010	Repaired portal member	n/a	n/a	n/a	n/a	n/a

² The original maximum load capacity was confirmed through an in-depth inspection of the substructure components, materials testing, and structural analysis modeling conducted in 2013.

Year	Truss Members	Timber Deck	Floor Beams	Stringers	Substructure	Miscellaneous
2012	Replaced deteriorated eyebar hangers	n/a	n/a	n/a	n/a	n/a
2013	n/a	n/a	•Strengthened floor beams •Repaired one floor beam connection to truss lower chord	•Braced stringers at floor beams abutments and piers •Replaced 43 stringers	n/a	n/a
2016	 Replaced missing pin caps Replaced select U-bolts Replaced truss diagonal U8-M9 	n/a	n/a	Replaced 44 stringers	n/a	Installed headache bars

Current Bridge Condition

In 2019, engineering work was underway in preparation for another rehabilitation project focusing on the masonry abutment condition issues, potential deck replacement, stringer replacement, and sway/lateral bracing repairs or replacement. Following a customer complaint and subsequent PennDOT District 4–0 Bridge Unit inspection that identified extensive timber deck and lateral truss bracing deterioration, the bridge was closed to all traffic, including bicyclists and pedestrians. As a result, the engineering work was paused as attention turned toward a more holistic evaluation of the bridge condition, existing situation, and constraints, and to a determination of bridge needs.

Roadway Geometry

When open, the bridge operated as a single lane structure with two-way traffic, yield controlled on either end of the bridge. The driver's view from the east (NY) side of the bridge heading westbound is pictured below (**Figure 8**), showing the yield condition and signage indicating that vehicles should yield to oncoming traffic. This approach has poor sight of the opposing (PA) traffic due to the bridge being situated at a higher elevation relative to the roadway approaching the bridge. The difference in elevation, along with the steepness in slope between the approach and the bridge elevations limits driver's ability to see whether vehicles, pedestrians or bicyclists are

on the bridge. However, sight distance across the bridge is substandard and problematic given the one lane available for vehicular travel.



Figure 8: New York Approach geometry with a view west of the approach on the east (New York) side of the bridge.

Nearby Projects

There are no funded recent, current, or near future planning studies in the vicinity. There are two ongoing transportation projects within the vicinity of the Skinners Falls Bridge. The River Road Bridge (SR 1004) over Calkins Creek superstructure replacement project is approximately 0.4 miles northwest of the Skinners Falls bridge and the Calkins Road Bridge (SR 1002) over the South Branch of Calkins Creek bridge replacement project is approximately 0.7 miles west. Both projects are in the preliminary engineering stage.

2 Project Purpose and Need

2.1 Background

The project purpose and need for the Skinners Falls Bridge Project was first developed in early 2021 in coordination with PennDOT, NYSDOT, and FHWA. The Purpose and Need Statement was established in accordance with PennDOT Publication 319 (2020) and the FHWA and Federal Transit Administration (FTA) joint *Guidance on Purpose and Need* (2003). As per this guidance, the project purpose and need identified what the project is intended to accomplish. The project purpose and need must be defined to identify the range of alternatives considered during project development. Defining the purpose and need is a requirement of NEPA, Section 106 of the National Historic Preservation Act of 1966 (NHPA); Section 4(f) of the U.S. Department of Transportation Act of 1966 (Section 4(f)); Section 404 of the Clean Water Act; and Pennsylvania Chapter 105 permit regulations.

During the development of the purpose and need, coordination with stakeholders and agencies was undertaken to understand the transportation needs associated with the bridge. Prior to the March 2021 virtual meeting, PennDOT advertised the meeting on its website and in the most circulated newspapers in the region. PennDOT also mailed postcards to property owners, residents, and business owners in the PEL study area. In March 2021, an online public meeting was held to capture public feedback and obtain information on how the public used the bridge prior to its closure. In addition, a project survey was conducted between March and June 2021. Interviews with stakeholders including NPS, emergency responders, local businesses, and public officials were also conducted in 2021. The feedback received from the public and the agencies was incorporated into the process of defining the project need in 2022. See Section 6 regarding agency coordination and public involvement. The complete Purpose and Need Statement as finalized in May 2022 is included in **Appendix C** and can be found on the PennDOT District 4–0 project web page: Skinners Falls Bridge Project (pa.gov).

2.2 Purpose

The project purpose is defined as an overarching statement of why the state departments of transportation are pursuing the project and defines the project's primary objectives.

The purpose of the project is to provide a safe and efficient crossing of the Delaware River at Skinners Falls for cars, trucks, trailers, emergency response vehicles, bicyclists, and pedestrians.

2.3 Needs

Project needs are tangible fact-based transportation problems and answer "why is the project needed." Project needs for the Skinners Falls Bridge project consist of the following:

Project Need 1: The Skinners Falls Bridge is currently closed to traffic due to its condition, which limits efficient access for residents, businesses, and recreational users.

Project Need 2: River rescue is negatively affected by the absence of a functional bridge in the vicinity of Skinners Falls.

Planning and Environmental Linkages (PEL) Study SR 1002 (Skinners Falls W Road) over Delaware River Damascus Township, Wayne County, PA Town of Cochecton, Sullivan County, NY

Project Need 3: Fire and medical emergency response are delayed due to the lack of a crossing at Skinners Falls.

Project Need 4: The Skinners Falls Bridge does not provide adequate accommodations for pedestrians, bicyclists, and recreational users in the area.

3 Alternative Development and Evaluation

3.1 Range of Alternatives

A range of alternative concepts was identified and screened for the Skinners Falls Bridge PEL study. The range of alternatives evaluated in the PEL study were developed based on concept-level engineering, with consideration given to meeting the project needs. The environmental resources mapped within the study area were identified from secondary source information and preliminary agency coordination. There are a number of important resources (threatened and endangered species, wild and scenic rivers, visual resources, etc.) in the study area, however certain resources were determined to be critical components of the planning level alternatives screening process, specifically the community and historic resources. Community and historic resources were determined to be the most critical resources at the planning level based on potential impacts to these resources.

Several of the alternatives would require changes to the JIBC Agreement. The JIBC Agreement outlines maintenance responsibilities for 10 bridges between Pennsylvania and New York, including Skinners Falls Bridge. Changes to the JIBC Agreement would require legislative action (**Appendix D**). Future studies will need to consider the legislative process and timeline that would be required if a No Build alternative variation (See Section 3.1.1) is identified as the preferred alternative.

During subsequent project development, all resources in the project area will undergo detailed investigation and analysis.

3.1.1 No Build

No Build Do Nothing Alternative:

The No Build Do Nothing Alternative consists of taking no action to rehabilitate or replace the existing bridge, which has been closed to all traffic, including pedestrians and bicyclists, since 2019. Existing vehicular detours that have been in place would remain permanently. Under this alternative, the bridge would remain closed, and no maintenance activities would be performed. The bridge would continue to deteriorate, and as a result of the continued deterioration, bridge failure would be inevitable. The bridge would be a serious hazard for recreational users of the Delaware River and adjacent properties, as the bridge could fall (in pieces or in its entirety) into the river. Changes to the JIBC Agreement would be required to reduce the number of bridges subject to the terms of the agreement.

Removal/Demolition Alternative:

The Removal/Demolition Alternative consists of the demolition of the existing bridge. The bridge components would then be transported to an approved offsite location for disposal. The bridge substructure elements, including the abutments and piers, would also be removed. This alternative would require a temporary causeway within the Delaware River to allow for the disassembly of the trusses as well as the removal of the piers and abutments. The Removal/Demolition Alternative would result in no crossing at this location once completed.

Changes to the JIBC Agreement would be required to reduce the number of bridges subject to the terms of the agreement.

Removal/Relocation and Reuse Alternative:

The Removal/Relocation and Reuse Alternative consists of the careful disassembly of the existing bridge. The bridge members would be catalogued and transported to a location for temporary storage. The bridge substructure elements, including the abutments and piers, would also be removed. This alternative would require a temporary causeway within the Delaware River to allow for the disassembly of the trusses as well as the removal of the piers and abutments. PennDOT would advertise the bridge's availability for adaptive reuse on its bridge marketing website. Adaptive reuse may include the use of the bridge offsite and off-system for nonvehicular traffic at facilities such as parks, rail trails, and university campuses. The Removal/Relocation and Reuse Alternative would result in no crossing at this location once completed. Changes to the JIBC Agreement would be required to reduce the number of bridges subject to the terms of the agreement.

3.1.2 Rehabilitation

The Skinners Falls Bridge was listed on the National Register of Historic Places (NRHP) as a rare example of an intact multiple span Baltimore through truss. The structure also retains its historic location over the Delaware River and its setting which was cited in the nomination as "unique". The Skinners Falls Bridge is also a contributing resource to the Milanville, PA historic district. The Milanville, PA historic district is a 19th and 20th century industrial development, noteworthy for its architecture of the same era (see Section 4.1.1 for more detail). A HBRA Phase 1 report has been prepared to determine whether the historic Skinners Falls Bridge can be rehabilitated without altering characteristic-defining features that qualify the bridge for listing on the NRHP.

The HBRA Phase 1 report evaluated 4-, 7-, and 10-ton rehabilitation options and considered whether the rehabilitation could be performed in compliance with the SOI Standards. The HBRA can be found on the PennDOT District 4–0 web page: Skinners Falls Bridge Project (pa.gov). The SOI Standards form the basis for work on historic properties, including all federal undertakings, and they often form the basis for state projects as well. This report also evaluated whether the proposed rehabilitation options would result in an adverse effect under Section 106 of the NHPA to the Skinners Falls Bridge as an individually NHRP-listed resource and as a contributing resource to the NRHP-listed Milanville Historic District. All three of the rehabilitation options (the 4-, 7-, and 10-ton options) described in the HBRA resulted in an anticipated Section 106 finding of No Adverse Effect on the bridge and the Milanville Historic District. As part of the HBRA Phase 1 report, the rehabilitation alternatives were not evaluated for their ability to meet the project needs.

In addition to the 4-, 7-, and 10-ton rehabilitation options, a Non-SOI compliant rehabilitation was also investigated. The Non-SOI complaint rehabilitation does not meet the SOI standards, but would still preserve some of the historic characteristics of the bridge. This type of

rehabilitation will be investigated further as part of the HBRA Phase 2 studies. The Non-SOI compliant rehabilitation will result in an anticipated Section 106 finding of Adverse Effect on both the bridge and the Milanville Historic District.

4-Ton Rehabilitation Alternative:

This minimum rehabilitation alternative would involve performing the least extensive rehabilitation work on the existing truss, focusing on replacement of the existing floor system and timber deck. A total of 15% of the truss members would be replaced in this alternative. Truss members would be replaced in kind with like materials (modern steel with higher yield strength) of equivalent size, shape, and connection details. As part of all rehabilitation alternatives, the activities would require the complete disassembly of the bridge and replacement of the floor system, including the timber deck, stringers, and floor beams. The disassembly is necessary to allow cleaning between all surfaces and galvanization of the members for future protection as well as replacement of all bridge pins with new shouldered bridge pins. The replacement shouldered bridge pins would also be modern steel. Once the work is complete, the trusses would be reassembled.

For the 4-Ton Rehabilitation Alternative, it would also be necessary to rehabilitate or replace the existing bearings that are not functioning properly and are in poor condition. As a result of the existing bearings' lack of functionality, the thermal movements of the bridge are being restricted, affecting the superstructure and substructure. In addition, the New York abutment is in critical condition, while the remaining substructure units are overall in fair condition. This rehabilitation option includes extensive repair of the New York abutment, involving the installation of a new pile foundation to support the reconstructed masonry abutments and wingwalls, replacement of beam seat capstones and bearing stones, reconstruction and repointing of the failed stone masonry abutment stem and wingwalls, and improvements to the existing drainage behind the stone abutment walls.

7-Ton Rehabilitation Alternative:

This alternative is similar to the minimum rehabilitation option, but also includes the replacement of an additional 3% of the truss members, for a total of 18% of the truss members, (specifically portions of the bottom chord and diagonals) to an extent commensurate with bringing the entire structure to a minimum 7-ton operating rating. Truss members would be replaced in kind with like materials (modern steel with higher yield strength) of similar size, shape, and connection details.

As part of all rehabilitation alternatives, the activities would require the complete disassembly of the bridge and replacement of the floor system, including the timber deck, stringers, and floor beams. The strengthening methods were not specified in the Draft Feasibility Study Report (AECOM 2014); however, various methods may be used. Final repairs would not be identifiable until the truss is disassembled during construction. Member condition would need to be evaluated near the pin connections once disassembled. For the 7-Ton Rehabilitation Alternative,

it would also be necessary to rehabilitate or replace the existing bearings that are not functioning properly and are in poor condition. As a result of the existing bearings' lack of functionality, the thermal movements of the bridge are being restricted, affecting the superstructure and substructure. Rehabilitation would restore the structure to its as-designed capacity³, as determined via calculation without materials testing results in the Draft Structural Assessment Report (AECOM 2013). This rehabilitation would be conducted without significantly altering the appearance of the bridge. The existing engineering function of the bridge would remain, as the overall truss configurations would be unchanged. The work to be performed on the truss would require the use of a temporary support system to allow for the removal of members and bridge pins.

For the 7-Ton Rehabilitation Alternative, it would also be necessary to rehabilitate/replace the existing bearings that are not functioning properly and are in poor condition. As a result of the existing bearings' lack of functionality, the thermal movements of the bridge are being restricted, affecting the superstructure and substructure. In addition, the New York abutment is in critical condition, while the remaining substructure units are overall in fair condition. This rehabilitation option includes extensive repair of the New York abutment, involving the installation of a new pile foundation to support the reconstructed masonry abutments and wingwalls, replacement of beam seat capstones and bearing stones, reconstruction and repointing of the failed stone masonry abutment stem and wingwalls, and improvements to the existing drainage behind the stone abutment walls.

10-Ton Rehabilitation Alternative:

This alternative would consist of repairing the bridge to a 10-ton operating rating, which would yield a higher structural capacity than the as-designed 1902 Skinners Falls Bridge. The Draft Structural Assessment Report (AECOM 2013) and the Draft Feasibility Study Report (AECOM 2014) contained information substantiating a 10-Ton Rehabilitation Alternative. Similar to the other rehabilitation alternatives, the 10-ton option would also include the replacement of all bridge pins, the entire floor system with new members of adequate capacity, and the timber deck system to ensure the extended service life of the structure. The 10-Ton Rehabilitation Alternative would include replacement, retrofit, and/or repair work to approximately 35% of the remaining truss members. A temporary bridge support structure, similar to the one proposed for the other alternatives, would be required for truss disassembly to permit replacement of members; cleaning, galvanizing, and painting; and reassembly of both truss spans.

For the 10-Ton Rehabilitation Alternative, it would also be necessary to rehabilitate or replace the existing bearings that are not functioning properly and are in poor condition. As a result of the existing bearings' lack of functionality, the thermal movements of the bridge are being restricted, affecting the superstructure and substructure. In addition, the New York abutment is in critical condition, while the remaining substructure units are overall in fair condition. This

³ The as-designed capacity was initially determined to be 7 tons from the structural assessment report. Material testing results refined the original as-designed capacity to 9 tons.

rehabilitation option includes extensive repair of the New York abutment, involving the installation of a new pile foundation to support the reconstructed masonry abutments and wingwalls, replacement of beam seat capstones and bearing stones, reconstruction and repointing of the failed stone masonry abutment stem and wingwalls, and improvements to the existing drainage behind the stone abutment wall.

Non-SOI Compliant Rehabilitation:

The Non-SOI Compliant Rehabilitation Alternative does not meet the SOI Standards but would still preserve some of the historic characteristics of the existing bridge. This type of rehabilitation would consist of a range of potential activities or improvements that will be investigated further as part of the HBRA Phase 2 studies, which will be conducted during future stages. The Non-SOI Compliant Rehabilitation Alternative considered in the PEL study consists of a modern two-span steel girder bridge with the trusses added as a decorative element to the outside of the superstructure, in recognition of the historic nature and aesthetics of the setting. As part of this alternative, the steel elements of the trusses would still need to be rehabilitated, and the top chords would need to be strengthened to meet stability requirements. Reuse of existing or introduction of new top lateral bracing would be incorporated depending on bridge width.

3.1.3 Full Replacement

Bridge replacement alternatives were evaluated as part of the PEL study. The replacement alternatives would result in the construction of a new, modern bridge in either the same location, known as online replacement, or a new modern bridge in a new location, known as offline replacement. For each of the replacement alternatives, the demolition and removal of the existing bridge is assumed. Per the current JIBC Agreement, the total number of bridges crossing the Upper Delaware River is limited to 10. Therefore, the construction of a replacement bridge at Skinners Falls would necessitate the removal of the existing bridge to maintain a total number of 10 bridges. Changing the number of bridges under the jurisdiction of the JIBC would require acts of the state legislatures in both Pennsylvania and New York. The conceptual bridge alignment locations are discussed below.

Conceptual Bridge Alignment Locations:

A total of six conceptual bridge alignment locations were developed as part of the PEL study (**Figure 9**). These conceptual alignments included bridge replacements and associated roadway improvements both upstream and downstream of the existing bridge and were developed using concept-level engineering. The conceptual bridge alignment locations were developed based on current roadway and structure design criteria. A generic steel girder bridge was assumed as the structure type for the evaluation of the conceptual bridge alignment. All the conceptual bridge alignments assume the removal of the existing Skinners Falls Bridge.

The following six conceptual bridge alignment locations were studied:

 Alignment 1: Online Replacement. This conceptual bridge alignment consists of the replacement of the bridge on the same alignment as the existing alignment, along with

- associated roadway work and driveway adjustments to tie into the vertical profile of the new bridge.
- Alignment 2: North Shift. This conceptual bridge alignment consists of the replacement of the bridge just to the north of the existing alignment. The Pennsylvania abutment would be shifted to the north, which would improve the approach roadway geometry on that side. The New York abutment would be shifted slightly north to provide for improved roadway geometry across the bridge while tying into the approach roadway on that side. This conceptual alignment would also require associated roadway work and driveway adjustments to tie into the vertical profile of the new bridge.
- Alignment 3A: North At-Grade Crossing: This conceptual bridge alignment consists of the
 replacement of the bridge approximately 670 feet upstream of the existing bridge. This
 alignment improves approach roadway geometry on both sides of the bridge. This
 alignment would bisect the existing campground and require substantial roadway
 approach work on the New York side, including an at-grade crossing of the Central New
 York Railroad. Approach roadway work on the Pennsylvania side is also required.
- Alignment 3B: North Over Railroad: This conceptual bridge alignment consists of the
 replacement of the bridge approximately 1,375 feet upstream of the existing bridge and
 is the furthest north of the alignments studied. This alignment improves approach
 roadway geometry on both sides of the bridge and avoids impacts to the Milanville
 Historic District. This alignment would require a viaduct over the existing campground and
 Central New York Railroad, as well as substantial approach work on both the Pennsylvania
 and New York sides.
- Alignment 4: South Shift: This conceptual alignment consists of the replacement of the bridge immediately downstream of the existing bridge. This alignment would shift both the Pennsylvania and New York abutments slightly south from the existing bridge and would tie into the existing approach roadways. This conceptual alignment would also require associated roadway work and driveway adjustments to tie into the vertical profile of the new bridge.
- Alignment 5: Downstream Replacement: This alignment consists of the replacement of the bridge approximately 1,050 feet downstream of the existing bridge and is the furthest south of the alignments studied. This alignment improves approach roadway geometry on both sides of the bridge and avoids impacts to the Milanville Historic District. This alignment would require substantial approach roadway work on both the Pennsylvania and New York sides.



Skinners Falls Bridge SR 1002-0230 over the Delaware River FIGURE 9: PROPOSED ALIGNMENTS MAP Long / Lat. 41.670139, -75.057724

Alignment 1

-- Alignment 3B

Alignment 2 - North Shift
 Alignment 4

Alignment 3A

Alignment 5



150 300





AECOM

4 Environmental Overview

The environmental overview for the PEL study analyzed secondary source information and relied on preliminary agency coordination to identify potential environmental resources within the PEL study area. As mentioned in Section 1.1, the study area for the Skinners Falls Bridge project is relatively small. The study area for resource investigation varied based on the sensitivity of the resource and availability of secondary source information. Cultural and Socioeconomic constraints are shown in **Figure 10.** Environmental constraints are shown in **Figure 11.**

During future stages of design, studies to determine the presence or absence of environmental resources and to determine avoidance and minimization measures for sensitive species may be required. Potential project-level impacts of a transportation alternative or alternatives will be evaluated in future studies in consultation with PennDOT, NYSDOT, FHWA, and the appropriate resource agencies.

4.1 Cultural Resources

Within the study area, aboveground historic resources consist of the Skinners Falls Bridge and the Milanville Historic District. Previous studies also indicate the presence of archaeological resources on the Pennsylvania side of the river. Both the aboveground historic resources and the archaeological resources are discussed below. Ongoing coordination with consulting parties under Section 106 of the NHPA is also presented.

4.1.1 Aboveground Historic Resources


Skinners Falls Bridge:

The Skinners Falls Bridge was listed on the NRHP in 1988 under Criterion C for Engineering as a rare example of an intact multiple-span Baltimore through truss bridge of moderate length. In 1901, the American Bridge Company was hired by the Milanville Bridge Company. The Milanville Bridge Company was formed to construct the Milanville Bridge, more commonly referred to as the "Skinners Falls Bridge." Construction of the bridge was completed in November of 1902 for \$14,000.

The primary character-defining features of the bridge are the two Baltimore through truss spans; truss configurations; and pin connections. Specifically, the structural members, including the top and bottom chords and the vertical and diagonal members, define the character of the truss configuration. Secondary character-defining features include the size and scale of the structure, portals, bracing, finials, decorative railings, bridge plaques, and decorative ornamentation. The structure retains its historic location over the Delaware River and its setting, which were cited in the original NRHP nomination as unique, as most Baltimore through truss bridges are found in other regions of the state. The Pennsylvania State Historic Preservation Office (PA SHPO), with assistance from PennDOT, conducted evaluations of metal truss bridges in 2018 and created a preservation prioritization system that ranked NRHP-eligible or listed bridges as having an exceptional, high, or moderate preservation priority based on several attributes. Exceptional and



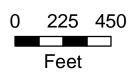
Skinners Falls Bridge SR 1002-0230 over the Delaware River FIGURE 10: CULTURAL AND SOCIAL / ECONOMIC MAP Long / Lat. 41.670139, -75.057724



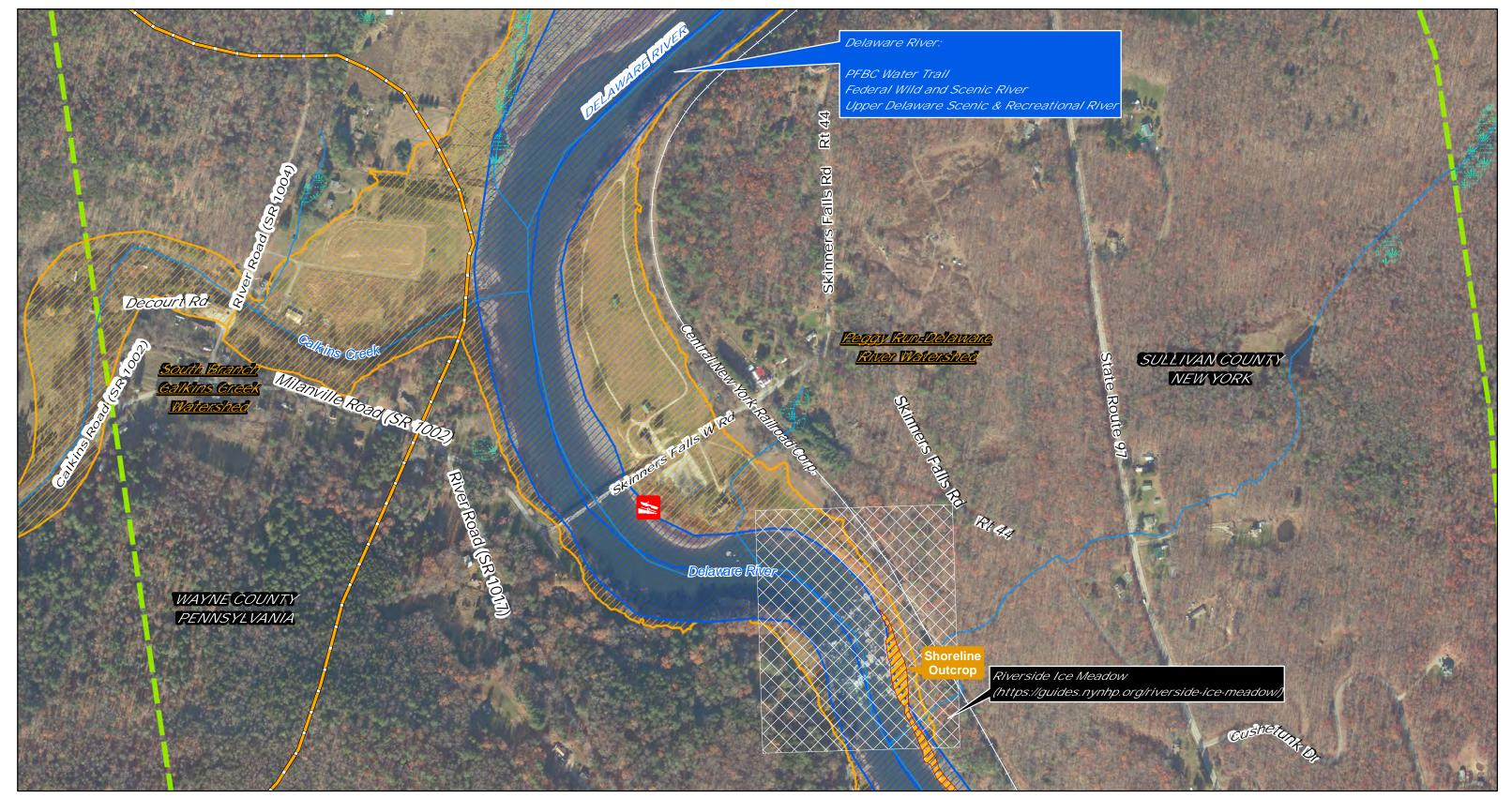
Skinners Falls Bridge - National Register Listed Milanville Historic District - National Register Listed



AECOM 625 W Ridge Pike Conshohocken, PA 19428







Skinners Falls Bridge SR 1002-0230 over the Delaware River FIGURE 11: ENVIRONMENTAL RESOURCES MAP Long / Lat. 41.670139, -75.057724

Source: Pennsylvania Emergency Management Agency, FEMA, USGS, CRIS, PA CRGIS, NWI, NHD, NYSDEC, NY State.

NYSDEC Skinners Falls Access Area NHP Natural Heritage Community Occurances NHP Significant Natural Community Occurance USGS HUC12 Watersheds

FEMA Zone AE FEMA Floodway Waterway

NPS-Upper Delaware Scenic & Recreational River Boundary

pennsylvania Engineering District 4-0 55 Keystone Industrial Park Road Dunmore, PA 19512

AECOM

225 450 **Feet**



NWI Wetlands 21 Date: 3/26/2024 high preservation priority bridges are usually rare, one-of-a-kind, or outstanding bridges within the remaining metal truss bridge population. The PA SHPO notes the historic preservation priority level of Skinners Falls Bridge as "Exceptional" because the bridge is one of only three representative examples of this type of truss bridge remaining in Pennsylvania. The New York State Historic Preservation Office (NY SHPO) notes it as "Significant" as it is the oldest example of an American Bridge Company Baltimore through truss highway bridge in the United States.

Milanville Historic District (Pennsylvania):

The Milanville Historic District was listed on the NRHP in 1993 under Criterion A for its association with the area's nineteenth- and twentieth-century industrial development, and under Criterion C for its noteworthy architecture of the same eras. The district's period of significance extends from 1815, reflecting the construction date of the earliest extant building, to ca. 1920, marking the end of the primary development period (Curtis 1992). Milanville was a center for lumbering, tanning, and wood distillation (creating industrial acids/chemicals from wood materials) during the nineteenth century, and played a key role in the history and development of the Upper Delaware Valley. The sawmill, tannery, and acid factory associated with these important industries are no longer extant; however, the residential and commercial buildings remain as evidence of the town's vitality during the period of significance (1815 to ca. 1920). The buildings include excellent examples of rural vernacular architecture, including the Milanville School, the Milanville Store, and the former barbershop, as well as examples of Greek Revival, Queen Anne, and Eastlake style dwellings. The Milanville-Skinners Falls Bridge also contributes to the historic district, representing an intact example of a Baltimore through truss bridge constructed during the district's period of significance. The district retains integrity of location, materials, design, setting, association, and feeling from the period of significance (1815 to ca. 1920). The NRHP boundary includes the historic core of the village as well as the Skinners Falls Bridge.

4.1.2 Archaeology

Preliminary investigations performed for projects along the Pennsylvania side of the river resulted in the identification of two archaeological sites within the study area: the Skinners Falls Bridge Tollhouse and the Volney and Milton Skinner Sawmill.

Additionally, 17 previously documented archaeological resources were identified in Pennsylvania Historical and Museum Commission's (PHMC's) online Cultural Resources Geographic Information System (CRIGIS), now known as Pennsylvania's Historic and Archaeological Resource Exchange (PA-SHARE), as being present within a 2-mile radius. These sites include both precontact period and historic period sites. No archaeological survey areas are shown on the NY SHPO Cultural Resources System (CRIS).

4.1.3 Consulting Parties

Under Section 106 of the NHPA, consulting parties and their comments must be considered throughout the project development process. A consulting party is an organization or individual with a demonstrated interest in the project due to their legal or economic relationship to the undertaking or affected property, or their concern with the undertaking's effects on historic

properties. In addition to local government representatives, property owners in the PEL study area, and local historical societies or preservation organizations, State Historic Preservation Officers (SHPOs) and Tribal Nations and their Tribal Historic Preservation Officers (THPOs) are always solicited as consulting parties for projects.

Consulting parties were initially solicited for repair projects in October 2012. In 2016, PennDOT initiated Tribal Notification by soliciting seven Tribal Nations. PennDOT received two responses; the Delaware Tribe accepted consulting party status, and the Delaware Nation declined consulting party status but requested to be involved in the project development process. Although the Delaware Nation declined and only two responses were received, PennDOT will continue to consult with all the Tribal Nations that ascribe religious and cultural significance to the study area. As the PEL process started, consulting parties were again solicited in October 2022. A total of 224 consulting party invitations were sent in late October 2022 to property owners, agencies, and organizations. Respondents from the 2022 solicitation were added to the existing consulting parties as of 2013. A total of 61 consulting parties were listed on PennDOT's public Section 106 consultation website, Pennsylvania Transportation and Heritage (PATH), at the time the PEL study report was written. Consulting party comments have been solicited at various stages of the PEL study, including development of the Draft Purpose and Need document and the HBRA Phase 1 report. Consulting parties will continue to be engaged during further stages of design as the Section 106 process continues.

4.2 Natural Resources

4.2.1 Wetlands and Waters

Preliminary desktop investigations indicated the presence of four ponds, which are classified as palustrine unconsolidated bottom as part of the U.S. Fish and Wildlife Service (USFWS) National Wetland Inventory (NWI) mapping within 0.4 mile of the existing bridge. No vegetated wetlands are present within the PEL study area based on NWI mapping.

Within 0.4 mile, the Delaware River, Calkins Creek, an Unnamed Tributary (UNT) to Calkins Creek, and a UNT to the Delaware River are the mapped perennial watercourses. Based on Pennsylvania Code Chapter 93, the perennial watercourses in the PEL study area on the Pennsylvania side have a designated use as High Quality-Cold Water Fishes and Migratory Fishes (HQ-CWF/MF), while the Delaware River is listed as Cold Water Fishes/Migratory Fishes (CWF). Within New York, the Delaware River and the UNT to the Delaware River are classified under Standard A(T) for trout waters and classification A surface waters for drinking water supply under the NYS Surface Water Classifications in 6 NYCRR 701. Based on the Pennsylvania Fish and Boat Commission (PFBC) information, the Upper Delaware River and Calkins Creek in the PEL study area are not stocked with trout, are not naturally reproducing trout streams, and are not Class A Wild Trout Waters. Based on New York State Department of Environmental Conservation (NYSDEC) information, the Upper Delaware River and UNT to the Delaware River are not stocked with trout.

4.2.2 Threatened and Endangered Species

Based on initial agency coordination, threatened and endangered species under federal and state jurisdiction are present within the PEL study area. Resource agencies indicated that the federally endangered dwarf wedgemussel (*Alasmidonta heterodon*) and several bat species are present within the study area and are under the jurisdiction of the USFWS. Based on agency coordination, there are potential populations of other sensitive species within the study area. Additional coordination with these agencies will be required to determine impacts to these species.

4.2.3 Habitat

Based on secondary source information, the New York side of the riverbank in the vicinity of the Skinners Falls Bridge contains the Riverside Ice Meadow, which is a significant ecological community. According to the New York Natural Heritage Program (NYNHP), this community is critically imperiled in New York (Rank S1) and occurs along rivers where floating pieces of ice are pushed up into the shore during the winter, forming an ice pack that remains into the spring. The scour due to ice and the spring ice melt create a herbaceous community with a short growing season.

Additionally, in the same vicinity, the shoreline outcrop natural community is present. The shoreline outcrop in this location has been determined by NYSDEC as a High Quality Occurrence of an uncommon community type. According to the NYNHP, plants take roots in the cracks of the bedrock where soil accumulates along shorelines of lakes and streams. The community is located on outcrops of non-calcareous rocks. This community type is listed as vulnerable in New York (S3) with "a couple thousand occurrences statewide" in the NYNHP.

In Pennsylvania, the Wayne County Natural Heritage Inventory indicates that the Milanville Riverwash Site has a good population of a state species of special concern and should be part of an overall protection strategy for the Delaware River. This county rank 4 site (rank 1 is for the highest priority sites) contains a Pennsylvania rare shrub that grows on gravel bars in the Delaware River. The gravel bars are periodically scoured and change every year with spring floods. The core habitat is located north of the existing farm field on the Pennsylvania side between River Road and the Delaware River. Supporting habitat for this site is located from the confluence between Calkins Creek and the Delaware River north beyond the PEL study area limits.

Based on the Pennsylvania Conservation Explorer, the entire PEL study area is located within the Upper Delaware Scenic River Important Bird Area. The Important Bird Areas are recognized as globally important habitat for the conservation of bird populations and are identified by BirdLife International.

4.3 Parks and Recreation

4.3.1 Scenic Rivers

The PEL study area is in the Upper Delaware Scenic and Recreational River unit, which was designated as an NPS unit in 1978. Also in 1978, the Upper Delaware River became a federal Wild and Scenic River designated by the federal Wild and Scenic Rivers Act (WSRA). The Upper Delaware is one of 10 national and Wild and Scenic Rivers that the NPS manages. The Skinners Falls Bridge is an element that supports the cultural and scenic Outstandingly Remarkable Values of the Upper Delaware Scenic and Recreational River unit. Outstandingly Remarkable Values are those elements of the Upper Delaware River that are worthy of special protection under the WSRA. Within the Upper Delaware Scenic and Recreational River unit, two scenic river segments and three recreational segments are present. The rationale for designations was described in the River Management Plan (COUP and NPS 1986) for the Upper Delaware River. Scenic river sections are free of impoundments and have shorelines or watersheds that are still largely primitive and shorelines that are largely undeveloped but accessible in places by roads. Recreational river areas are those river sections that are readily accessible by road or railroad, that may have some development along their shorelines, and that may have undergone some impoundments or diversions in the past. The Delaware River section between Callicoon, NY, and Narrowsburg, NY, is a recreational river section. This section contains the Skinners Falls Bridge.

Section 7(a) of the Wild and Scenic Rivers Act

The WSRA of 1968 (Public Law 90–542; 16 U.S.C. 1271 et seq.) creates protections for certain rivers with outstanding natural, cultural, and recreational values so that they are preserved in a free-flowing condition for citizens' enjoyment. The NPS classifies the Delaware River as a Scenic and Recreational River in the PEL study area. PennDOT and NYSDOT have coordinated with the NPS throughout the PEL study regarding the Delaware River.

Review of a future project may be required under Section 7(a) of the WSRA. The WSRA requires evaluation of the impacts of "water resources projects" (bridges or roadway construction projects) within the river's bed or banks.

4.3.2 Scenic Byways

The Upper Delaware Scenic Byway runs along NYS Route 97, and their Corridor Management Plan (CMP) is titled "An Enhancement Concept for the Upper Delaware Scenic Byway." This CMP document involved resolutions by multiple municipalities, plus review and approval by the Scenic Byways advisory board chaired by the NYSDOT Commissioner, as a prerequisite to the NY State legislature amending highway law to officially designate the byway. The CMP includes an inventory of intrinsic qualities, tourism resources, and visitor services that form the basis of designation of the corridor as a scenic byway, including scenic resources and historic resources. The Inventory of Intrinsic Qualities, Tourism Resources and Visitor Services section is a robust part of the document which includes the Skinners Falls Bridge in the Historic Resources section with a photo and a short description. A map of the byway corridor shows the Skinners Falls Bridge marked with a historic site icon, and it is also listed in a table of Points of Interest. "Cultural

Interest Area" Manual on Uniform Traffic Control Devices signs on the Upper Delaware Scenic Byway point tourists towards the bridge.

4.3.3 Recreational Areas

As noted above, the PEL study area is in the Upper Delaware Scenic and Recreational River unit. Primary recreational activities consist of boating along the Upper Delaware River, including canoeing, kayaking, and tubing. Additionally, recreational fishing and swimming are popular activities. Skinners Falls, an important river rapid along this section of the Delaware River, is located approximately 0.25 mile downstream of the Skinners Falls Bridge.

Within the southeast quadrant of the PEL study area, the NYSDEC owns and operates the Skinners Falls access area for recreational, non-motorized boaters. The access area consists of a 52-car parking lot and a partial concrete pad for launching canoes and kayaks. The planned improvements to this area, described in Sullivan County's *Site Designs for Six River Access Points* (2015) and prepared by NYSDEC, include upgraded and expanded parking, a permanent comfort station, and Americans with Disabilities Act accessibility. As of late 2023, these proposed improvements have not been implemented. The Skinners Falls main beach is located along a section of gravelly shoreline on the New York side of the river and is popular for picnicking and sunbathing.

Additionally, on the New York side, the southeast quadrant includes the Lothian House Bed and Breakfast/Lou's Tubes, which provides lodging, inner tube rentals, and an antique shop. Lander's Campground and River Trips, located within the northeastern quadrant, offers kayak, raft, and inner tube rentals and includes a campground and snack shop.

Within the PEL study area on the Pennsylvania side, no additional recreational resources are present. However, the NPS Upper Delaware headquarters is located approximately 4.2 miles south of the bridge along River Road. The NPS also has a ranger station located approximately one-half mile west of the bridge along River Road. This ranger station is the closest emergency response facility to the bridge and to Skinners Falls.

4.3.4 Water Trails

The Upper Delaware River within the PEL study area is also part of the 250-mile-long Delaware River Water Trail. The Delaware River Water Trail extends from Hancock, NY, to Trenton, NJ, and is popular with recreational boaters including canoes, rafts, tubes, and small fishing boats. Boaters can access the river from the NYSDEC-operated Skinners Falls access area on the New York side.

4.4 Socioeconomic Resources

4.4.1 Population, Housing and Environmental Justice

Population

According to US Census Data (ACS 2021), the total population of Wayne County, PA, was 51,244, and of Census Tract 9605, which contains the PEL study area, was 3,638. The total population of Sullivan County, NY, was 78,806, and of Census Tract 9522, which contains the PEL study area, was 1,360. The median age for Wayne County was 48.4 and for Sullivan County was 43.2.

Housing

In Sullivan County, total housing units were reported to be 49,564; 70% were one-unit structures, and 63.9% were owner-occupied units. For Wayne County, total housing units were reported to be 31,937; 84% were one-unit structures, and 80.7% were owner-occupied units. Census Tract 9605 in Wayne County, PA, had a total of 2514 housing units; 89.1% were one-unit structures and 89.4% were owner-occupied units. Census Tract 9522 in Sullivan County, NY, had a total of 1,118 housing units; 84% were one-unit structures and 79% were owner-occupied units.

Environmental Justice

Executive Order 12898, "Federal Actions to Address Environmental Justice in Minority and Low-Income Populations" (February 11, 1994), directs federal agencies to identify and address, as appropriate, disproportionately high and adverse human health or environmental effects of programs, policies, and activities on minority and low-income populations. Recently, Executive Order 14096, "Revitalizing Our Nation's Commitment to Environmental Justice for All" (April 21, 2023), added additional protected populations of tribal affiliations and disability. In addition, the Executive Order 14096 amended the criteria to address the cumulative impacts of environmental and other burdens, and the legacy of racism or other structural or systemic barriers. The new executive order also removed "disproportionately high" from the definition and replaced it with "disproportionate." For transportation projects that use federal funds, the FHWA must identify disproportionate and adverse health or environmental effects on minority and low-income populations.

American Community Survey (ACS) 2022 Census data for the census tracts and Wayne County, PA, and Sullivan County, NY, are included in **Table 2** and **Table 3** respectively. At a screening level, the percentages of non-Hispanic minority population, which included people of color, and Hispanic populations within Census Tract 9605 were slightly higher than the county average, while the percentage of individuals in poverty was below the county average. For Census Tract 9522, the percentages of the non-Hispanic minority population, Hispanic population, and individuals in poverty were all below the county average.

At a screening level, the percentages of non-Hispanic people of color minority population, Hispanic population, and disabled population were above the county average. Therefore, environmental justice (EJ) communities may be present within the census tract that includes the PEL study area on the Wayne County, PA, side of the river. Public, stakeholder, and agency

coordination conducted to date has not indicated the presence of an EJ community within the PEL study area. As with the other resources described in this section, additional studies and evaluations regarding EJ communities will be needed in future stages of design.

Table 2: Pennsylvania Environmental Justice Populations

Geography	Non- Hispanic People of Color Minority Population	Hispanic Population	Native American Population	Disabled Population	Individuals in Poverty	
Census Tract 9605, Wayne County, PA	9.5 %	6.9%	0%	23.2%	5.6%	
Wayne County, PA	6.3%	4.3%	0.15%	17.0%	11%	

Table 3: New York Environmental Justice Populations

Geography	Non- Hispanic People of Color Minority Population	Hispanic Population	Native American Population	Disabled Population	Individuals in Poverty
Census Tract 9522, Sullivan County, NY	6.7%	4.6%	0%	12.2%	10.5%
Sullivan County, NY	18.3%	15.6%	0.19%	16.4%	14.7%

4.4.2 Commercial and Economic Development

Land use planning documents for both New York and Pennsylvania did not indicate significant current or planned growth or designated growth areas (Sullivan County 2020; Wayne County Economic Development Corporation 2020). The Wayne County Comprehensive Plan Update (Wayne County 2010) stated that the regional economy is expected to continue to evolve from an agricultural and manufacturing economy to a rural residential and tourism-based economy.

The southeast quadrant of the project area in New York includes the Lothian Bed and Breakfast/Lou's Tubes, which provides inner tube rentals, lodging, and an antique shop.

Lander's Campground and River Trips, located within the northeastern quadrant in New York, offers kayak, raft, and inner tube rentals, and a campground and snack shop.

On the New York side, the entire PEL study area is zoned as the Hamlet District. The purpose of the Hamlet District is to provide for neighborhood commercial development in areas of the town that represent important meeting places and exhibit existing commercial activity but lack public sewer facilities.

In Pennsylvania, in the northwestern quadrant to the west of the bridge the PEL study area is residential and includes the Milton Skinner house and associated barn. The house is located on the west side of SR 1002 and the barn is located on the east side of the road.

On the Pennsylvania side, the entire PEL study area is located within the Zone River District (RD). The RD's intent is to conform with the requirements of the federal WSRA and for the NPS to allow for the enjoyment of the Delaware River Valley. In contrast, a River District designation is not present within the zoning regulations for the New York side. As described in Section 1 (Introduction and Study Background), as part of the Upper Delaware River Management Plan, the Upper Delaware Council (UDC) was established to oversee the implementation of the River Management Plan. The UDC includes representation from both states, the Delaware River Basin Commission, and up to 15 river towns and townships. Currently, both the Town of Cochecton and Damascus Township have representation within the UDC. Any project located within the Upper Delaware Scenic and Recreational River unit must comply with the Land and Water Use Guidelines, which were published in the Final River Management Plan. Upper Delaware Scenic and Recreational River (COUP and NPS 2015). As prescribed in the River Management Plan, UDC reviews development activities and land use regulations. In coordination with the UDC, the NPS determines substantial conformance with the Land and Water Use Guidelines included in the River Management Plan.

4.4.3 Community Services and Facilities

Within the project study area, no schools are present. The PEL study area is served by the Wayne Highlands School District in Pennsylvania and the Sullivan West School District in New York. No places of worship or cemeteries are mapped within the PEL study area.

4.4.4 Emergency Services

As part of the development of the project purpose and need, the project team coordinated with emergency responders within the PEL study area.

As previously noted in Section 4.3.2, Skinners Falls is located downstream of the Skinners Falls Bridge. Skinners Falls is a 100-yard-long stretch of rapids that is a popular recreation attraction. Water rescue calls are common in this area. In 2021, the NPS reported that since May 2017, there have been 151 major incidents, to which the NPS Ranger Station in Milanville, PA, responded, requiring use of the Skinners Falls Bridge and the adjacent Delaware River access location in New

York. The NPS is the primary responder for all river emergencies but is assisted by the surrounding fire departments of both states. The gross weight of the NPS river response vehicles is 4.5 tons. River rescues are dynamic operations conducted in a constantly changing environment and requiring large teams of coordinated rescuers. As a result, rescue operations and emergency response depend on access to both sides of the river, both upstream and downstream of the falls, to facilitate the initial search for victims, to provide adequate response and care, and finally to extract any victims from the scene. Furthermore, Milanville, PA, is used as a landing zone for "life flight" helicopters for emergencies and first responders of both states if critical emergency medical care is required following a river rescue. During a 2023 field meeting with PennDOT and NYSDOT, the NPS reiterated its concerns as the primary responder and noted the continued occurrence of incidents within the vicinity of Skinners Falls.

Emergency service providers on both sides of the river depend on each other for mutual aid. Lake Huntington Volunteer Fire Department and Narrowsburg Fire Department, both located in New York, stated they each respond to approximately 12 mutual aid calls per year that require them to cross into Pennsylvania (see **Figure 12**).



Figure 12: Emergency Services Locations

Although the Lake Huntington Volunteer Fire Department is in New York, it provides service to the Milanville, PA, area through a mutual aid agreement and is usually the first fire department to arrive on the scene of emergencies in the Milanville area (see **Table 4**). The Lake Huntington

Volunteer Fire Department stressed the need for a bridge over the Delaware River near Skinners Falls that can handle the weight and size of firefighting apparatuses. According to the Lake Huntington Volunteer Fire Department, the inability to cross the Skinners Falls Bridge increases its response time. The Lake Huntington Volunteer Fire Department previously used the Skinners Falls Bridge in accordance with the weight postings. For an incident in Milanville, firefighters would cross the bridge in a light-duty truck or car and wait to meet the firefighting apparatus once it arrived via the detour route. Equipment upgrades have prevented the use of the bridge by firefighting apparatuses in past decades; the newer Lake Huntington Volunteer Fire Department firefighting apparatuses weighed more, while the bridge's weight posting continued to be limited. The nearest bridges spanning the river are the Cochecton-Damascus Bridge to the north and the Narrowsburg Bridge to the south. Both bridges were recently rehabilitated and have no load postings or vertical clearance postings. These bridges can carry all emergency vehicles.

Table 4: Emergency Services Proximity

Fire Department	Driving Distance from Station to Milanville General Store*	Response Time without Skinners Falls Bridge*	Response Time with Skinners Falls Bridge*
Lake Huntington Volunteer Fire Department	8 miles	14 minutes	9 minutes
Narrowsburg Fire Department	6 miles	13 minutes	10 minutes
Equinunk Volunteer Fire Company	11 miles	19 minutes	19 minutes
Welcome Lake Fire Department	8 miles	18 minutes	18 minutes

^{*}According to Google Maps

The Narrowsburg Fire Department is in Narrowsburg, NY, south of the Skinners Falls Bridge. The Narrowsburg Fire Department also provides mutual aid to Pennsylvania, including Milanville. The Narrowsburg Fire Department has used the Skinners Falls Bridge for emergency response, complying with the applicable weight postings; their rescue truck and mini pumper truck, which each have a gross vehicle weight of 8.5 tons, have complied with the weight postings.

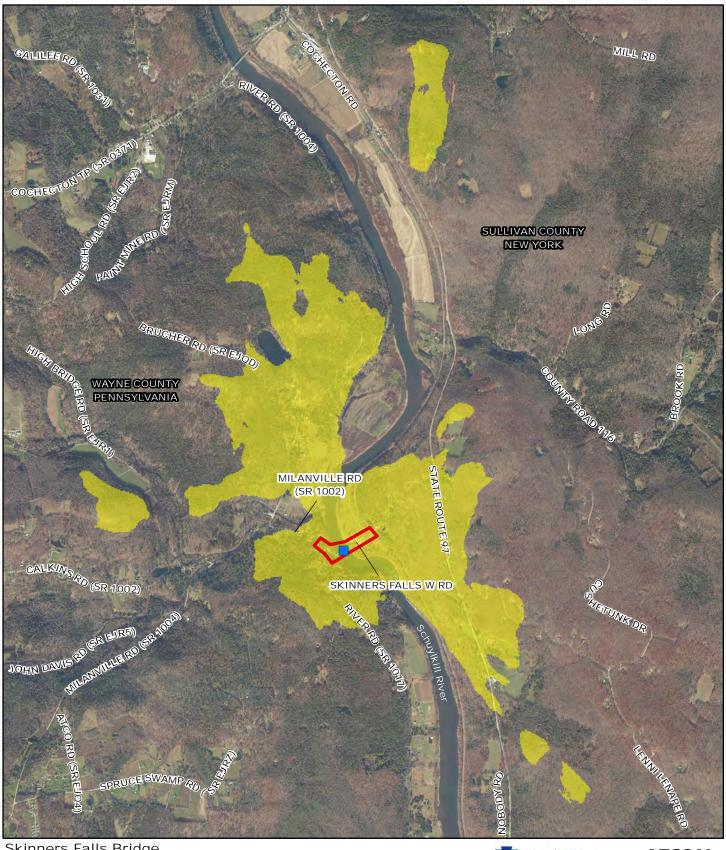
The Equinunk Volunteer Fire Company, the primary responder in Pennsylvania, stated that access to withdraw water for firefighting is not currently available on the Milanville side of the Skinners Falls Bridge. Water is primarily sourced from the New York side of the Delaware River, and multiple fill-ups are often required for fire calls.

In 2020, local officials, stakeholders, and the NPS submitted a Joint Position Statement that included a section regarding emergency response. The statement reiterated the importance of the Skinners Falls Bridge's connection between Pennsylvania and New York, and the increased emergency response time caused by its load posting and closure.

4.4.5 Visual Resources

The existing Skinners Falls Bridge is a visually striking structure within its surrounding landscape, contrasting with the natural character of the Delaware River and its setting. The PASHPO rated this bridge an "Exceptional" resource, the highest category within their preservation prioritization system. The NYSHPO rated the bridge a "Significant" resource, as it is the oldest example of an American Bridge Company Baltimore through truss highway bridge in the United States. As an authentic visible historic resource of exceptional value, it is also a visual resource of exceptional value. The bridge is a visible structure that supports the cultural and scenic Outstandingly Remarkable Values of the Upper Delaware Scenic and Recreational River unit as well and is considered worthy of protection under the federal WSRA. The thinness of the metal truss members and the roadway deck that make up the existing bridge give the bridge a sense of visual lightness and unobtrusiveness in the landscape. The bridge's setting is primarily characterized by mature wooded vegetation growing up to and along the edge of the river.

Existing topography, mature tree cover, and the shape of the river create a well-defined and discrete viewshed for the bridge (Figure 13). The bridge stands within its original context and is a point of interest for many recreational viewers. It is visible from nearby historic and community resources, including the Milanville Historic District, the Skinners Falls NPS boat launch, Skinners Falls Beach, local businesses, and the Delaware River itself. As an important resource for recreational viewers, it also has an associated importance for commercial and economic businesses and development related to local tourism. The bridge is also visible from single-family homes located along adjacent hillsides. The bridge may be visible from additional locations during winter months when trees are bare. Preservation of the bridge in its original context was raised by the community during the initial public meeting and the Purpose and Need comment period. Additional study is needed to determine the project viewshed and potential viewshed impacts associated with the various project alternatives.



Skinners Falls Bridge SR 1002-0230 over the Delaware River FIGURE 13: PRELIMINARY VIEWSHED MAP Long / Lat. 41.669659, -75.058519

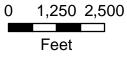
Date: 3/26/2024. Source: Aerials: PEMA 2018. Base: PASDA & NYS Point of Observation (Assuming 10m deck (Assuming 10m deck Engineering District 4-0 height & 1.6m observer 55 Keystone Industrial Park Road Dunmore, PA 19512 height)

pennsylvania

AECOM

625 W Ridge Pike Conshohocken, PA 19428

Project Area Viewshed





5 Alternatives Screening

The alternative evaluation process conducted during the PEL study identified a range of alternatives and then screened them based on their ability to meet the project purpose and need, as well as on environmental, engineering, and cost considerations. Concept-level engineering was performed to develop the build alternatives, along with a generic bridge type. Concept-level impact analysis of environmental, cultural, and socioeconomic resources was then undertaken to evaluate the degree of impacts associated with each build alternative. Where appropriate, potential minimization and/or mitigation measures were also included. Concept-level impact tables for each of the alternatives listed below are included in **Appendix E**.

Concept-level costs for all the PEL study alternatives were developed to assist with the planning and programming of funds for the future stages of the project. These include estimated construction costs, anticipated mitigation costs for impacts to historic resources, and lifecycle costs. Lifecycle costs were evaluated over a 100-year duration, which is consistent with the typical lifecycle assumed for a modern bridge.

5.1.1 No Build

No Build Do Nothing

The No Build Do Nothing Alternative consists of no maintenance or rehabilitation activities except ongoing inspection. Because the No Build Do Nothing Alternative does not include any rehabilitation activities, the bridge will continue to remain closed to all traffic and its condition will continue to deteriorate. Bridge failure would be inevitable. It is acknowledged that this alternative would not be safe or reasonable and is only being carried forward for comparison purposes. The approaches would be signed as dead-ends, and no pedestrian or vehicular crossing would be present at this location. Environmental and cultural resources would be impacted once the bridge fails, necessitating its removal. Adverse effects to both the Skinners Falls Bridge and the Milanville Historic District are anticipated. Impacts to environmental resources, including the Delaware River, threatened and endangered species, and parks and recreational resources are anticipated due to the need to construct causeways to remove the bridge from the river. This alternative does not meet the purpose and need.

Concept-level costs for this alternative include the costs for demolition and historic mitigation. Lifecycle costs for this alternative are zero, as no bridge would be present at this location.

Removal/Demolition Alternative

The Removal/Demolition Alternative consists of the demolition of the existing bridge. The bridge substructure elements, including the abutments and piers, would be removed. The approaches would be signed as dead-ends, and no pedestrian or vehicular crossing would be present at this location. Environmental and cultural resources would be impacted as part of the demolition. Adverse effects to both the Skinners Falls Bridge and the Milanville Historic District are anticipated. Impacts to environmental resources, including the Delaware River, threatened and endangered species, and parks and recreational resources, are anticipated due to the need to

construct causeways to remove the bridge from the river. This alternative does not meet the purpose and need.

Concept-level costs include the costs for the demolition and removal of the bridge. Historic mitigation costs for the adverse effect to the Skinners Falls Bridge and Milanville Historic District are included. Lifecycle costs for this alternative are zero, as no bridge would be present at this location.

Removal/Relocation and Reuse Alternative

The Removal/Relocation and Reuse Alternative consists of the careful disassembly of the existing bridge. The bridge would then be catalogued and transported to a location for temporary storage. The bridge substructure elements, including the abutments and piers, would also be removed. The approaches would be signed as dead-ends, and no pedestrian or vehicular crossing would be present at this location. Environmental and cultural resources would be impacted as part of the disassembly. Adverse effects to the Milanville Historic District are anticipated. The potential exists for a "No Adverse Effect" finding for the Skinners Falls Bridge, assuming reuse in a new location, but an "Adverse Effect" finding for the Milanville Historic District is anticipated. PennDOT would advertise for the bridge's availability on its bridge marketing site for adaptive reuse. Adaptive reuse may include the use of the bridge offsite and off-system for non-vehicular traffic at facilities such as parks, rail trails, and university campuses. Impacts to environmental resources, including the Delaware River, threatened and endangered species, and parks and recreational resources, are anticipated due to the need to construct causeways to remove the bridge from the river. This alternative does not meet the purpose and need.

Concept-level costs include the costs for the disassembly of the bridge. These costs do not include the restoration or relocation of the bridge. Historic mitigation costs for the adverse effect to the Milanville Historic District are included. Lifecycle costs for this alternative are zero, as no bridge would be present at this location.

5.1.2 Traditional Rehabilitation (4-, 7-, 10-ton) Alternative

For the purposes of the alternatives screening, the 4-ton, 7-ton, and 10-ton rehabilitation alternatives were considered together as one rehabilitation alternative. The Traditional Rehabilitation Alternative may result in minimal impacts to environmental resources, although temporary impacts due to the use of temporary causeways to perform the rehabilitation would be necessary. As documented in the HBRA Phase 1 report, the 4-, 7-, and 10-ton alternatives would be conducted in compliance with the SOI Standards. As a result, a No Adverse Effect finding for the NRHP-listed Skinners Falls Bridge and a No Adverse Effect finding for the NHRP-listed Milanville Historic District are anticipated. Impacts to environmental resources, including the Delaware River, threatened and endangered species, and parks and recreational resources, are anticipated due to the need to construct causeways to perform the rehabilitation. Dry hydrants, signalization of each approach, and a striped bicycle/pedestrian lane are enhancements that can be included with this alternative to address some of the identified project needs that may not

currently be provided by the Traditional Rehabilitation Alternative. The Traditional Rehabilitation Alternative and the ability of its associated enhancements to meet the purpose and need will be determined in future stages of the project.

Concept-level costs include the costs for the rehabilitation according to the SOI Standards, along with costs for enhancements such as dry hydrants and signalization. Lifecycle costs for the Traditional Rehabilitation Alternative assume regular maintenance and rehabilitation activities to maintain the bridge and preserve load capacity.

5.1.3 Non-SOI Compliant Rehabilitation Alternative

The Non-SOI Compliant Rehabilitation Alternative considered in the PEL study consisted of a modern two-span steel girder bridge with the trusses added as a decorative element to the outside of the superstructure, in recognition of the historic nature and aesthetics of the setting. As part of this alternative, the existing steel members would still need to be rehabilitated, and the top chords would need to be strengthened to meet stability requirements. Adverse effects to both the Skinners Falls Bridge and the Milanville Historic District are possible. Impacts to environmental resources, including the Delaware River, threatened and endangered species, and parks and recreational resources, are anticipated due to the need to construct causeways to remove the bridge from the river. The ability of the Non-SOI Compliant Rehabilitation Alternative to meet the purpose and need will be further revisited in future stages of the project. Additionally, the implementation of such a rehabilitation consists of a range of potential activities or improvements that will be investigated further as part of the HBRA Phase 2, which will be conducted during future stages.

Concept-level costs for this alternative include the costs for new substructure units, new beams, new deck, new railing, along with reuse of the existing truss members, as well as costs to mitigate the potential Section 106 adverse effects to historic resources. Lifecycle costs for this non-traditional rehabilitation assume regular maintenance and rehabilitation activities to maintain the bridge and preserve load ratings.

5.1.4 Full Replacement

For the purposes of the PEL study, the Full Replacement Alternative initially consisted of six variations based on the proposed alignment of the replacement structure. A four-span bridge was assumed for screening purposes. Proposed alignments are shown in **Figure 14**. For all full replacement alignments, impacts to environmental resources, including the Delaware River, threatened and endangered species, and parks and recreational resources are anticipated due to the need to construct causeways to perform the replacement. Concept-level costs for the Full Replacement Alternative's proposed alignments were not developed as part of the initial screening.



Skinners Falls Bridge SR 1002-0230 over the Delaware River FIGURE 14: PROPOSED ALIGNMENTS MAP Long / Lat. 41.670139, -75.057724

Alignment 1

-- Alignment 3B

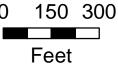
Alignment 2 - North Shift
 Alignment 4

-- Alignment 3A

Alignment 5



e Industrial Park Road Conshohocke nore, PA 19512





AECOM

Alignment 1: Online Replacement

The online replacement alternative assumes a four-span bridge with approximately 1,650 linear feet of roadway and structure improvements. The online replacement would result in new piers within the Delaware River and potential improvements to the approach roadway geometry within the floodway and floodplain along the approaches. The online replacement is largely confined to the footprint of the existing bridge and immediate approaches, so the overall impacts associated with this alternative are generally lower than the offline alternatives. The substandard geometry of the roadway approaches would likely remain. As previously stated, all the replacement alternatives discussed in the PEL study would result in impacts to the existing Skinners Falls Bridge, which is a NRHP-listed historic resource. Furthermore, the replacement alternatives would also result in impacts to the NHRP-listed Milanville Historic District. Slightly over two acres of right-of-way impacts affecting approximately eight parcels are possible with this alternative.

Alignment 2: North Shift

The north shift alternative consists of approximately 1,500 linear feet of roadway and structure improvements with a proposed structure 88 feet longer than the online replacement alternative. The environmental impacts associated with the north shift are similar to the online replacement alternative, although due to the increases in structure length, slightly higher waterway impacts are anticipated. Impacts to the Milanville Historic District and the existing Skinners Falls Bridge and right-of-way impacts are similar to the online alternative. Over two acres of right-of-way impacts affecting approximately eight parcels are possible for this alternative. This alternative has comparatively lower business impacts compared to other offline alternatives.

Alignment 3A: North At-Grade Crossing

The north at-grade crossing alternative consists of approximately 3,600 linear feet of roadway and structure improvements, with a proposed structure length 58 feet longer than the online replacement alternative. This alternative improves the roadway geometry on the Pennsylvania side. This alternative would require the most roadway and structure improvements of the alternatives considered in the PEL study. In addition to the fill and riprap associated with this alternative, a crossing of a UNT to Calkins Creek would be required for the approach roadway on the Pennsylvania side. To build the new roadway approaches leading to the relocated bridge, increased fill within the floodway and floodplain would be required for this alternative. This alternative would also result in a new at-grade crossing of the railroad and in impacts to both the Milanville Historic District and the existing Skinners Falls Bridge. Comparatively high amounts of right-of-way, particularly from the campground on the New York side, would be required for this alternative. Under 7 acres of right-of-way impacts affecting approximately 18 parcels are possible with this alternative.

Alignment 3B: North Over Railroad

This alternative consists of approximately 2,900 linear feet of roadway and structure improvements, with a proposed structure length 783 feet longer than the online replacement

alternative. The structure is anticipated to be a viaduct and is the longest of the alternatives evaluated in the PEL study.

A new crossing over the railroad would be required. In addition to the fill and riprap associated with this alternative, a crossing of a UNT to Calkins Creek would be necessary for the approach roadway on the Pennsylvania side. To build the new roadway approach on the Pennsylvania side, extensive fill within the floodplain would be required for this alternative. This alternative would result in impacts to both the Milanville Historic District and the existing Skinners Falls Bridge. As a result of the location of this alignment, comparatively high amounts of right-of-way, particularly from the campground on the New York side, would be required. Over 5 acres of right-of-way impacts affecting approximately 12 parcels are possible with this alternative.

Alignment 4: South Shift

The south shift alternative consists of approximately 1,700 linear feet of roadway and structure improvements, with a proposed structure 18 feet shorter than the online replacement alternative. The environmental impacts associated with the south shift are like those of the online replacement alternative, and relatively low floodway impacts are anticipated. The Milanville Historic District and the existing Skinners Falls Bridge and right-of-way impacts are similar to those for the online alternative. Under three acres of right-of-way impacts affecting approximately nine parcels are possible with this alternative.

Alignment 5: Downstream Replacement

The downstream replacement alternative consists of approximately 3,100 linear feet of roadway and structure improvements, with a proposed structure length 74 feet longer than the online replacement alternative. The amount of roadway and structure improvements is high compared to the alternatives in the immediate vicinity of the existing bridge. In addition to the fill and riprap associated with this alternative, a crossing of a UNT to the Delaware River would be required for the approach roadway on the New York side. Increased fill within the floodway and floodplain would be required to construct the new roadway approach on the New York side. The location of this alternative makes it the closest alternative to Skinners Falls and presents concerns regarding the potential for ice jams to affect the proposed bridge. This alternative also results in impacts to the Natural Heritage Community occurrences for the Riverside Ice Meadow and shoreline outcrop. Comparatively high amounts of right-of-way, particularly from the businesses on the New York side, would be required for this alternative. Slightly under six acres of right-of-way impacts affecting approximately 11 parcels are possible with this alternative. This alternative would result in impacts to both the Milanville Historic District and the existing Skinners Falls Bridge.

5.1.5 Alternatives Screening Summary

The proposed alternatives were presented to the agencies and stakeholders at the Agency Coordination Meetings (ACM) and Project Advisory Committee (PAC) Meetings. The benefits and disadvantages of the proposed alternatives screening are presented in **Table 5.** The benefits and

disadvantages of the alternatives to critical resources, including community and historic resources, were evaluated. Additionally, consideration was given to safety, engineering, and the visual landscape. During this phase of the alternatives analysis, a Non-SOI Compliant Rehabilitation Alternative was not presented. Subsequent to these meetings the Non-SOI Compliant Rehabilitation Alternative was added to the proposed alternatives. The Non-SOI Compliant Rehabilitation Alternative has benefits and disadvantages similar to those of the online replacement alternative, but it offers some aesthetic improvements by retaining the original bridge members.

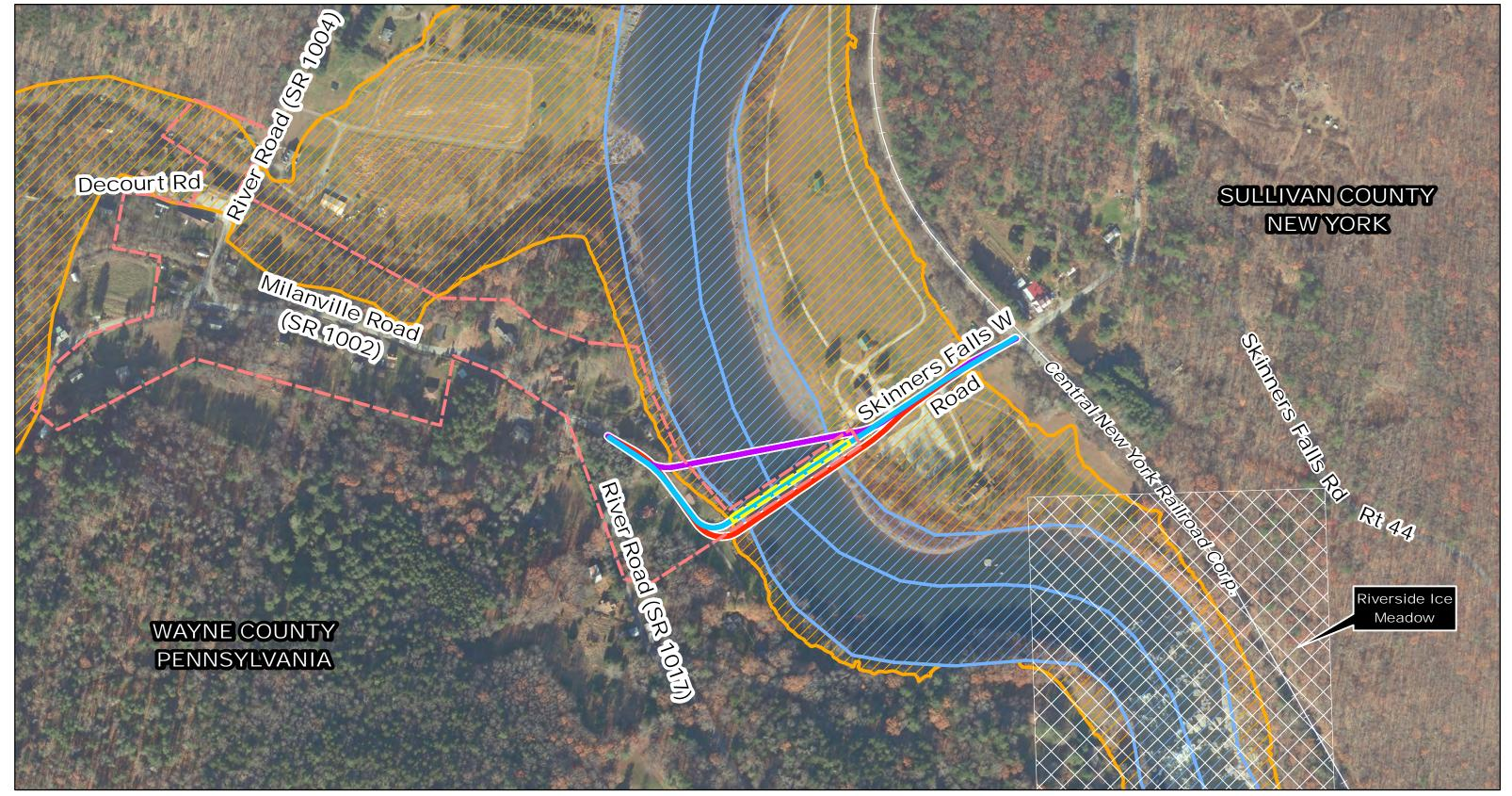
Table 5: Alternative Benefits and Disadvantages

Table 5: Alternative Benefits and Disadvantages				
Alternatives	Benefits	Disadvantages		
No Build Do Nothing No Build Removal/Demolition	Removes safety hazard	 Impacts to Milanville Historic District and historic bridge Becomes a safety hazard Changes visual landscape Impacts to Milanville Historic District and historic bridge Changes visual landscape 		
No Build Removal/Relocation/Reuse	Removes safety hazard	 Impacts to Milanville Historic District and historic bridge Changes visual landscape 		
Traditional Rehabilitation (4-, 7-, 10-ton)	 Meets the Secretary of Interior Standards Maintains existing visual context Minimizes impacts to Milanville Historic District 	 Limited weight capacity Single-lane bridge width Substandard approach geometry remains 		
Non-SOI Compliant Rehabilitation	 Retains some historic materials Maintains aspects of existing visual context 	 Impacts to Milanville Historic District and historic bridge Changes visual landscape 		
Alignment 1 (Online Replacement)	 Minimizes right-of- way impacts Low business impacts 	 Impacts to Milanville Historic District and historic bridge Substandard approach geometry likely remains Changes visual landscape 		

Alignment	Benefits	Disadvantages
Alignment 2 (North Shift)	 Improves roadway geometry Low business impacts 	 Impacts to Milanville Historic District and historic bridge Increased right-of-way impacts compared to online replacement Changes visual landscape
Alignment 3A (North At-Grade Crossing)	 Improves roadway geometry Shorter bridge than Alignment 3B 	 Impacts to Milanville Historic District and historic bridge Potential viaduct Bisects campground Increased fill in floodplain/floodway Additional grade crossing of railroad Changes visual landscape
Alignment 3B (North over Railroad)	Crosses over railroad on viaduct	 Impacts to farmland Impacts to Milanville Historic District and historic bridge Longest bridge (viaduct) Bisects campground Requires new overhead bridge crossing of railroad north of existing at-grade crossing Existing at-grade crossing to remain to provide local access to the businesses Changes visual landscape
Alignment 4 (South Shift)	Shortest bridgeLow business impacts	 Closest to boat launch Impacts to Milanville Historic District and historic bridge Substandard approach geometry likely remains Changes visual landscape
Alignment 5 (Downstream Replacement)	Provides scenic vantage point over falls	 Closest to falls and has impacts to Natural Heritage Community Impacts to Milanville Historic District and historic bridge Concerns with ice jams Widening of River Hideaway Drive Changes visual landscape

Based on the presentation of the benefits and disadvantages, the offline alignments consisting of Alignments 3A, 3B, and 5 were recommended for elimination from further study due to floodway/floodplain impacts, business impacts, and right-of-way impacts, as well as the size of bridge and length of the roadway improvements. The replacement alignments recommended for further study are Alignment 1, Alignment 2, and Alignment 4 (**Figure 15**). Concept-level costs for these three alignments were generated to develop a range of costs for the full replacement alternative, and they include the costs for a new bridge as well as costs to mitigate the Section 106 adverse effects to historic resources.

As a result of the feedback received from the ACM and the PAC, as well as discussions with FHWA, PennDOT, and NYSDOT in the summer and fall of 2023, the alternatives were further screened for meeting the purpose and need based on preliminary planning level assessments, the level of potential historic resource effects, estimated construction costs, estimated mitigation costs for historic resources, lifecycle costs, and overall costs. The screening process recommendations are to carry the following alternatives forward for future project development: No Build Do Nothing, Removal/Demolition, Removal/Relocation and Reuse, Traditional Rehabilitation, Non-SOI Compliant Rehabilitation, and the Full Replacement (Online/Alignments 1, 2 and 4) alternatives (Table 6).



Skinners Falls Bridge SR 1002-0230 over the Delaware River FIGURE 15: ALIGNMENTS FOR FURTHER STUDY MAP Long / Lat. 41.670139, -75.057724

Alignment 1 (Online Replacement) Alignment 2 (North Shift)

Alignment 4 (South Shift)

Skinners Falls Bridge -National Register Listed Milanville Historic District

NHP Significant Natural Community Occurance FEMA Zone AE

Engineering District 4-0 55 Keystone Industrial Park Road Dunmore, PA 19512 150 300

Feet

pennsylvania

625 W Ridge Pike

A_ECOM

Source: Pennsylvania Emergency Management Agency, FEMA, USGS, CRIS, PA CRGIS, NWI, NHD, NYSDEC, NY State.

- National Register Listed **FEMA Floodway**

Table 6: Alternatives Matrix

Proposed Alternative	Description	Meets Purpose and Need	Potential Section 106 Effects	Estimated Construction Costs*	Estimated Mitigation Costs*	Lifecycle Costs for 100 years*	Overall Cost*
No Build Do Nothing	No permanent or maintenance work. Bridge eventually fails. Meets none of the needs and presents a safety hazard.	No	Adverse Effect to the bridge and historic district	\$2–2.5 M	\$2-2.5 M for Adverse Effect to the bridge; \$500 K to \$1 M for Adverse Effect to Milanville Historic District	\$0	\$4–5 M
Removal/ Demolition	Demolish and scrap bridge, deadend PA/NY approaches	No	Adverse Effect to the bridge and historic district	\$2.7 M	\$2-2.5 M for Adverse Effect to the bridge; \$500K to \$1 M for Adverse Effect to the Milanville Historic District	\$0	\$4.7–5.2 M
Removal/ Relocation and Reuse	Disassemble bridge (does not include restoration or relocation) available for adaptive reuse	No	Potential for No Adverse Effect to the bridge, but Adverse Effect to the historic district	\$6.9 M	\$500 K to \$1 M for Adverse Effect to the Milanville Historic District	\$0	\$7.4–7.9 M

Proposed Alternative	Description	Meets Purpose and Need	Potential Section 106 Effects	Estimated Construction Costs*	Estimated Mitigation Costs*	Lifecycle Costs for 100 years*	Overall Cost*
Traditional Rehabilitation to 4,7,10 Tons	SOI-compliant rehabilitation. Retain current width. Potential enhancements: Move running boards for motorized vehicles to one side. Create pedestrian/bicycle lane on other side. Signalize on both ends. Add a dry hydrant adjacent to the bridge.**	TBD**	Potential for No Adverse Effect to the bridge and historic district	\$16.9–19.1 M	\$0	\$32 M	\$48.9–51.1 M
Non-SOI Compliant Rehabilitation	Explore retaining some historic materials while providing a bridge meeting needs. (Assume two-span modern steel bridge with truss attached as a decorative element paying homage to the historic setting.)	TBD	Adverse Effect to the bridge and historic district. Assume no other historic impacts.	\$22.7–35.1 M	\$2-2.5 M for Adverse Effect to the bridge; \$500 K to \$1 M for Adverse Effect to the Milanville Historic District	\$40 M	\$64.7–77.6 M
Full Replacement (Alignments 1, 2, and 4)	Assumes an online or immediately adjacent replacement. Carries full loads. Accommodates pedestrians and cyclists. Addresses sight distance challenges.	Yes	Adverse Effect to the bridge and historic district. Likely additional impacts to other contributing elements of the historic district.	\$11.5–26.5 M	\$2-2.5 M for Adverse Effect to the bridge; \$500K to \$1M for Adverse Effect to the Milanville Historic District	\$29–55 M	\$42.5–84 M

^{*}Costs in 2023 US dollars

K = thousand M = million SOI = Secretary of the Interior TBD = To Be Determined

^{**} Additional enhancements, which may include dry hydrant and signalization, could be included to potentially meet project needs and are shown for cost consideration.

6 Agency Coordination and Public Involvement

6.1 Public Engagement

The Skinners Falls Bridge PEL study included a Coordination Plan for Public and Agency Involvement (Coordination Plan) that guided and informed agency coordination and public involvement activities. Public and agency coordination was continuous throughout the PEL process (**Figure 17**), and the various methods and activities to support this coordination are described in the following sections.

6.1.1 PEL Study Communications

The following tools were implemented to enhance communication with the public:

Skinners Falls Bridge Website

The PEL study sub-site hosted on PennDOT District 4–0's website was created in early 2021 as an information hub to announce public meetings. It has been updated as PEL study milestones have occurred. A link to the website can be found at: Skinners Falls Bridge Project (pa.gov) (Figure 16).



Figure 16: PennDOT Skinners Falls Bridge Webpage.

A brief description of the Skinners Falls Bridge Project can also be found on the NYSDOT Region 9 web page. The link can be found at: Skinners Falls-Milanville Bridge Project.

The PennDOT PEL Study website content has included or may include the following:

- PEL study fact sheets, updates, and public information materials, including public meeting dates
- PEL study photos or videos
- Contact information for the Project Hotline (email and phone number)
- Meeting announcements
- Media releases
- PEL study reports, as appropriate
- PEL study milestones and schedule

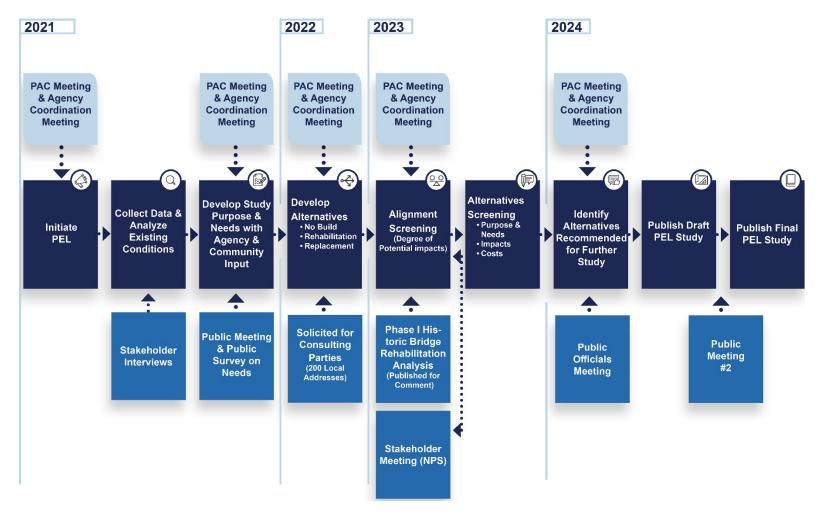


Figure 17: Public Involvement Timeline

- Online form(s) to gather contact information and feedback
- Visualization materials (e.g., renderings, drawings, maps, photos, videos) to provide visual examples of design concepts
- Links to other related web pages

As appropriate, comments and responses were recorded and included in the public and stakeholder tracking log, technical reports, and PEL study record. Future website content is not limited to the items listed above and could contain additional information as the PEL study is released. It is anticipated that the website will contain an overview of the PEL study history and process, with a link to the PEL study as well as information related to future studies.

PEL Study Survey and Comment Forms

Immediately following the virtual public meeting held on March 30, 2021, a project survey was conducted to capture public feedback on transportation needs and data on how the public used the bridge prior to its closure. The public survey and comment form was made available via the project website or by request, and had a 60-day comment period between March 31 and June 1, 2021. Public comments were also received through email, mail, and phone. Those who provided comments with contact information were added to the PEL study contacts list for future outreach.

The survey results and public comments were incorporated into the draft Purpose and Need Statement. The draft purpose and need document and public comment form was available on the project website and had a 60-day comment period between December 8, 2021, and February 7, 2022. Public comments were also received through email, mail, and phone. The Public Comment Response Report and the final Purpose and Need Statement are both available on the PennDOT Skinners Falls web page.

Public Meeting Notifications

Prior to the March 2021 virtual public meeting, PennDOT advertised the meeting on its website and in the most circulated newspapers in the region. The website and the newspapers provided an overview of the PEL study and included links to the project materials and an online survey/public comment form, as well as a link to allow access to the upcoming virtual public meeting. The articles also included the phone number and email for the Skinners Falls Bridge Hotline.

PennDOT also mailed postcards to property owners, residents, and business owners in the PEL study area that announced the meeting and the Public Comment Period.

Following the March 2021 public meeting, PennDOT disseminated information about, and solicited public input on, the Skinners Falls Bridge through advertisements in local newspapers between March and April 2021. The articles provided an overview of the PEL study and directions on how to locate the public comment form on the PennDOT District 4–0 website.

PennDOT will follow this same notification process for the second public meeting.

Stakeholder Database

PennDOT maintained a Stakeholder Database throughout the PEL study and will maintain one during future studies. All people who provided their contact information during the 60-day public survey comment period or via the project hotline were added to a contact list for future outreach and meeting notification. All project stakeholders are also included in this list. The PEL study team and PennDOT continued to expand the Stakeholder Database, as needed, through the PEL study phase.

Media

PennDOT has been responsive to press inquiries to date. Prior to the public meeting on March 30, 2021, and throughout the PEL study to date, PennDOT has disseminated information about, and solicited public input on, the Skinners Falls Bridge through advertisements in local newspapers.

6.1.2 Project Advisory Committee

The Project Advisory Committee (PAC) was made up of major stakeholders who represent the needs and priorities of the community. PAC meetings have been held throughout the PEL study process as documented in **Table 7.** PAC members were responsible for the following:

- Provide information on local and regional needs, issues, and activities related to Skinners Falls.
- Advise the PEL study team on transportation needs and goals.
- Communicate with constituents about the PEL study.
- Encourage public participation.

The following stakeholders make up the PAC:

- Town of Cochecton
- Damascus Township Board of Supervisors
- National Park Service (NPS)
- Sullivan County Planning Commissioner
- Upper Delaware Council (UDC)
- Wayne County Board of Commissioners Chair
- Wayne County Director of Planning

Table 7: PAC Coordination Points

Coordination Point	Date of Coordination	Information Presented/Discussed
PAC #1	February 22, 2021	PEL Study Initiation and Discussion of Needs
PAC #2	September 23, 2021	PEL Study Update
PAC #3	January 19, 2023	Public and Agency Coordination Plan PEL Study Update Final Purpose and Need Statement
PAC #4	May 24, 2023	Result of Phase I Alternatives Assessment
PAC #5	February 28, 2024	Alternatives Recommended to be Advanced for Further Study

PennDOT intends to transition the PAC established during the PEL study into future studies seamlessly. If it is determined through the PEL study that it is appropriate for a member of the PAC to change, PennDOT would coordinate with FHWA to modify or extend a formal invitation letter to the member. Additionally, if other potential major stakeholders were determined to be needed for their expertise or technical knowledge during future studies that was not necessary in the PEL study, PennDOT and the FHWA would formally invite the new member to the PAC in a manner consistent with the PEL study invitations.

6.1.3 Stakeholder Interviews and Meetings

Stakeholder involvement was a key component of the PEL study and is another source of input beyond what is received from the public at large. The Skinners Falls Bridge PEL study stakeholders include:

The National Park Service

In addition to being a Cooperating Agency and a member of the PAC, the NPS also serves as a stakeholder. The NPS is the primary responder for all river emergencies but is assisted by the surrounding fire departments of both states. In May 2014, the NPS provided information about the types and sizes of their rescue vehicle fleet to PennDOT. From May through September 2017, the Milanville NPS Ranger Station responded to 151 major incidents, which required use of the Skinners Falls Bridge and the adjacent Delaware River access location in New York. The NPS used the Skinners Falls Bridge in these incident responses. NPS river response vehicle access is a concern for the NPS as a stakeholder. In September 2019, PennDOT met with the NPS to provide details about the bridge inspection and anticipated rehabilitation approaches.

Representatives from PennDOT and NYSDOT met with the NPS at the bridge in July 2023. The goal of the meeting was for PennDOT and NYSDOT to hear directly from the NPS and to learn from the NPS about the bridge, its significance, and NPS roles and responsibilities to the Upper Delaware Scenic and Recreational River. Additionally, the NPS provided information on emergency response, ecological features, and other features, and a brief discussion of future technical studies also took place.

Emergency Responders

A joint Position Statement was issued on March 4, 2020, by representatives from local agencies and organizations, including Damascus Township, the Upper Delaware Council, the Chamber of the Northern Poconos, the Upper Delaware Scenic and Recreational River, the Town of Cochecton, Lake Huntington Fire Department, the Upper Delaware Scenic Byway Committee, and the Wayne County Planning Commission. The Position Statement asserted that the Skinners Falls Bridge is needed to provide emergency response, support the local economy, and connect the adjacent Pennsylvania and New York communities.

Between March and June 2021, the PEL study team conducted interviews with the Lake Huntington Fire Company in New York; the Narrowsburg Fire Department in New York; the Equinunk Volunteer Fire Company in Pennsylvania; the Welcome Lake Fire and Rescue in Pennsylvania; and the Wayne County 911 Dispatch in Pennsylvania. Key themes from the emergency responders included fire truck capacity needed, increased emergency response time with Skinners Falls Bridge closed, additional river crossing facilities, river rescues more feasible from the Pennsylvania side, Equinunk Volunteer Fire Company's use of river water to fill tanker trucks, and the fact that river access only exists on the New York side.

Local Businesses

Telephone interviews were held with four local businesses near the bridge between May and June 2021. In summary, these businesses cited a range of desires, including the desire that the bridge be used mainly as a pedestrian/bicycle connection but also to accommodate personal vehicles and ambulances, and the need for truck and trailer access across the bridge.

The PEL study team held stakeholder meetings as needed to address specific project issues or concerns. The means for contacting the PEL study team with concerns included a Project Hotline (telephone number) and an email address. The Project Hotline information was provided at the March 30, 2021, virtual Public Meeting, and is posted on the PennDOT District 4–0 project web page. Stakeholder meetings were documented and included in the public outreach technical file.

Public Officials

PennDOT and NYSDOT began coordination with elected officials in March 2021 to provide information about the Skinners Falls Bridge PEL study and to notify them of the upcoming public meeting to be held on March 30, 2021. PennDOT also notified public officials in December 2021 to make them aware that the Purpose and Need Statement was available for review and comment.

To date, elected officials have included:

- Town of Cochecton—Town Board Supervisor
- New York Assembly/New York State Representative—Aileen Gunther
- New York Senate—Mike Martucci (2021) Peter Oberacker (2023), Sullivan County
- Pennsylvania House of Representatives—Michael Peifer (2021) Joseph Adams (2023),
 Wayne County

PA Senate—Lisa Baker, Wayne County

PennDOT and NYSDOT coordinated with elected officials throughout the PEL study phase to provide information so they could understand how the PEL study and future recommendations could affect their constituents. A public officials briefing will be held prior to the next public meeting.

6.1.4 Public Meetings

Since the PEL study was initiated, one public meeting was held on March 30, 2021. The meeting was held in a virtual format, in accordance with COVID-19 mitigation efforts in place at that time. Approximately 145 people were recorded as attending the meeting. The PEL study team put on a PowerPoint presentation to present a project overview and to explain the PEL study process. They also discussed local needs. The meeting was followed by a period of comments and questions. Public comments were also received through email, mail, and phone (Figure 18). The top four comments mentioned restoration, historic significance, maintaining a crossing, and the aesthetics which reflect the significance of the Skinners Falls Bridge to the community.

The public comments were considered when developing the final Purpose and Need Statement. Fifty-seven survey responses were received. Approximately two-thirds of respondents (37) agreed that the Draft Project and Need adequately documented the transportation purpose and needs for the Skinners Falls Bridge Project. Greater than half (32) of the respondents replied that there are no other transportation purpose(s) or need(s) not identified, with slightly less than half (25) responding that there are other purposes or needs that haven't been identified. The responses to the write-in comments from the survey are addressed as part of the overall comment and response section. The remainder of the document summarizes all the comments received and there were comments on historic preservation, alternatives, safety, emergency response, large trucks, environmental impacts (including visual), tourism, industry and the public involvement process. Public presentations, survey results, and comment response documents are available on the website at Skinners Falls Bridge Project (pa.gov).

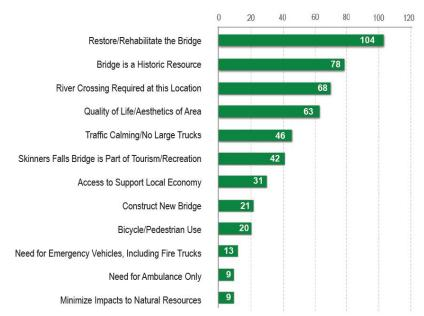


Figure 18: Email Comments and Survey Response Summary

A second in-person public meeting will be held to present the results of the PEL study to the public. This in-person public meeting is anticipated to take place between the release of the draft PEL study and final PEL study. Presentation materials, display boards, and a comment form will be posted to the project website. The results of the second public meeting will be documented in the final PEL report.

6.2 Agency Coordination

Federal, state, and local officials and agencies were given opportunities to be engaged in the PEL study. The following sections provide an overview of the coordination with these agencies.

6.2.1 Cooperating and Participating Agencies

As documented in the Public and Agency Coordination Plan, Cooperating Agencies include federal agencies that have jurisdiction by law or special expertise over an environmental resource that could be impacted by a federal action (for example: a federal permit, federal funding, or federal legislation). The roles and responsibilities of the Cooperating Agencies are found in **Table 8.** During the PEL study, key consensus points for the Cooperating Agencies include purpose and need, range of alternatives, and alternatives to be carried forward for future study.

Table 8: Agencies Invited to be Cooperating Agencies

Agency Name	Responsibilities	Response to Invitation
National Park Service	Oversee Wild and Scenic Rivers Act. Participate in the consensus process for purpose and need, range of alternatives, and alternatives recommended for further study.	Accepted
New York State Department of Environmental Conservation	Permitting jurisdiction New York State environmental permits. Participate in the consensus process for purpose and need, range of alternatives, and alternatives recommended for further study.	Accepted
Pennsylvania Department of Environmental Protection	Permitting jurisdiction Pennsylvania State Environmental Permits. Participate in the consensus process for purpose and need, range of alternatives, and alternatives recommended for further study.	Accepted
U.S. Army Corps of Engineers	consensus process for nurnose and need range of	
U.S. Environmental Protection Agency	Permitting jurisdiction under Section 404/401 of the Clean Water Act. Participate in the consensus process for purpose and need, range of alternatives, and alternatives recommended for further study.	Accepted
U.S. Fish and Wildlife Service	Endangered Species Act Consultation. Participate in the consensus process for purpose and need, range of alternatives, and alternatives recommended for further study.	Accepted

Participating Agencies include federal, state, or local agencies or Tribal Nations that could have an interest in the PEL study. Each Cooperating Agency is a Participating Agency, but many Participating Agencies are not Cooperating Agencies. Nongovernmental organizations and private entities cannot serve as participating agencies. The roles and responsibilities for the Participating Agencies are summarized in **Table 9**. Eight of the agencies invited to become Participating Agencies accepted the invitation.

Table 9: Agencies Invited to be Participating Agencies

Table 9: Agencies Invited to be Participating Agencies				
Agency Name	Responsibilities	Response to Invitation		
Absentee-Shawnee Tribe of Indians of Oklahoma	Provide meaningful and timely input and information on culturally sensitive tribal matters, resources, and places. Provide input on the PEL study.	Not Accepted		
Damascus Township	Provide meaningful and timely input on local agency issues regarding infrastructure, land use/development, and community features.	Accepted		
Delaware Nation, Oklahoma	Provide meaningful and timely input and information on culturally sensitive tribal matters, resources, and places. Provide input on the PEL study.	Not Accepted		
Delaware River Basin Commission	Provide meaningful and timely input regarding the identification of issues related to the Delaware River.	Not Accepted		
Delaware Tribe of Indians, Oklahoma	Provide meaningful and timely input and information on culturally sensitive tribal matters, resources, and places. Provide input on the PEL study.	Accepted		
Eastern Shawnee Tribe of Oklahoma	Provide meaningful and timely input and information on culturally sensitive tribal matters, resources, and places. Provide input on the PEL study.	Not Accepted		
New York State Historic Preservation Office, Technical Preservation Bureau	Section 106 of the National Historic Preservation Act consultation, cultural resources review and concurrence.	Accepted		
New York State Department of Environmental Conservation Bureau of Fisheries	Provide meaningful and timely input regarding the identification of issues on aquatic and terrestrial species of concern under its jurisdiction.	Not Accepted		
Onondaga Nation	Provide meaningful and timely input and information on culturally sensitive tribal matters, resources, and places. Provide input on the PEL study.	Not Accepted		
Pennsylvania (PA) Department of Agriculture	Provide meaningful and timely input regarding the identification of issues within its jurisdiction.	Not Accepted		
PA Department of Conservation and Natural Resources	Provide meaningful and timely input regarding the identification of issues within its jurisdiction.	Accepted		
PA Fish and Boat Commission	Provide meaningful and timely input regarding the identification of issues on aquatic and terrestrial species of concern under its jurisdiction in the study area. Responsible for review and approval of the Aids to Navigation Plan.	Accepted		

Agency Name	Responsibilities	Response to Invitation
PA Game Commission	Provide meaningful and timely input regarding the identification of issues regarding wildlife species and game lands.	Not Accepted
Pennsylvania Historical and Museum Commission (PHMC)	Section 106 of the National Historic Preservation Act consultation, cultural resources review and concurrence.	Accepted
Saint Regis Mohawk Tribe, New York	Provide meaningful and timely input and information on culturally sensitive tribal matters, resources, and places. Provide input on the PEL study.	Not Accepted
Shawnee Tribe	Provide meaningful and timely input and information on culturally sensitive tribal matters, resources, and places. Provide input on the PEL study.	Not Accepted
Stockbridge-Munsee Community, Wisconsin	Provide meaningful and timely input and information on culturally sensitive tribal matters, resources, and places. Provide input on the PEL study.	Accepted
Sullivan County Soil and Water Conservation District	Oversight of National Pollutant Discharge Elimination System (NPDES) permits for construction activities.	Not Accepted
Town of Cochecton	Provide meaningful and timely input on local agency issues regarding infrastructure, land use/development and community features.	Not Accepted
United States Coast Guard	Provide meaningful and timely input regarding the identification of issues within their jurisdiction.	Not Accepted
Wayne County Conservation District	Oversight of NPDES permits for construction activities.	Accepted

6.2.2 Agency Coordination Meetings

PennDOT holds monthly ACMs and field views for transportation projects and studies across Pennsylvania. Transportation projects and studies can be placed on the agenda by request to PennDOT's Central Office. Federal and state resource agencies have a standing invitation to the ACMs. For this project, New York state agencies were also invited to the ACMs. For the PEL study, special invitations to attend the ACM were provided to local agencies and Federally Recognized Tribal Nations that requested Participating Agency status. During the PEL study, key consensus points for the Cooperating Agencies included purpose and need, range of alternatives, and Alternatives recommended for further study. A total of five ACM meetings were held throughout the PEL process (Table 10).

Table 10: Agency Coordination Meetings

Coordination Point	Date	Information to be Presented/Discussed	Input Requested
ACM #1	February 24, 2021	PEL Study Initiation and Introduction to PEL	None
ACM #2	October 27, 2021	PEL Study Update	None
ACM #3	December 14, 2022	Draft Public and Agency Coordination Plan Final Purpose and Need	Agency Comment on Coordination Plan Cooperating Agencies Consensus on Purpose and Need
ACM #4	May 24, 2023	Result of Phase I Alternatives Assessment	Cooperating Agencies Consensus on Phase I Alternatives
ACM #5	February 28, 2024	Alternatives Recommended to be Advanced for Further Study	Cooperating Agencies Consensus on Alternatives Recommended to be Advanced for Further Study

7 Next Steps

The PEL study for the Skinners Falls Bridge was prepared to identify the transportation needs within the study area, identify a range of alternatives to be considered, and evaluate those alternatives based on their ability to meet the project needs and to minimize potential impacts to environmental, cultural, and socioeconomic resources.

7.1 Alternatives Recommended for Further Study

Table 11 provides a summary of the alternatives that, after evaluation, were recommended to be advanced for future project development.

Table 11: Alternatives Recommended for Further Study

Table 11: Alternatives Recommended for Further Study			
Proposed Alternative	Description	Recommended for Further Study	
No Build Do Nothing	No permanent or maintenance work. Bridge eventually fails. Meets none of the project needs and presents safety hazard.	Yes—While the No Build Do Nothing Alternative does not meet the purpose and needs, it is carried as the baseline against which to compare all other alternatives.	
Removal/ Demolition	Demolish and scrap bridge, deadend PA/NY approaches.	Yes—While the Bridge Removal/Demolition Alternative does not meet the purpose and needs, it is recommended for further study to determine if it is an economically feasible option.	
Removal/ Relocation and Reuse	Disassemble bridge (does not include restoration or relocation).	Yes—While the Bridge Removal/Relocation and Reuse Alternative does not meet the purpose and needs, it is recommended for further study to determine if it is an economically reasonable option.	
Traditional Rehabilitation to 4,7,and 10 tons	Secretary of the Interior (SOI) -compliant rehabilitation. Retain current width. Potential enhancements: Move running boards for motorized vehicles to one side. Create pedestrian/bicycle lane on the other side. Signalize on both ends. Add a dry hydrant adjacent to the bridge.*	Yes—The three Rehabilitation Alternative Options are compliant with the SOI Standards. They will be recommended for further study to determine which needs are met and to determine the impacts of the alternatives.	

Proposed Alternative	Description	Recommended for future study
Non-SOI Compliant Rehabilitation	Explore retaining some historic materials while providing a bridge meeting needs. (Assume two-span modern steel bridge with truss attached as a decorative element paying homage to the historic setting.)	Yes— It is TBD if the Non-SOI Compliant Rehabilitation Alternative can meet the purpose and needs. It is recommended for further study to determine impacts and reasonableness of the alternatives.
Full Replacement	Assumes an online or immediately adjacent replacement. Carries full loads. Accommodates pedestrians and cyclists. Addresses sight distance challenges.	Yes—The Full Replacement Alternative can meet the purpose and needs. It is recommended for further study to determine impacts and reasonableness of the alternatives.

^{*}Additional enhancements, which may include dry hydrant and signalization, could be included to potentially meet project needs and are shown for cost consideration.

HBRA Phase 2

Phase 1 of the HBRA was prepared to evaluate whether 4-, 7-, and 10-ton rehabilitations would be SOI compliant. Phase 2 of the HBRA will include additional rehabilitation options that may meet the SOI Standards. Phase 2 of the HBRA will also examine whether the proposed rehabilitation options meet the project purpose and need. Phase 2 of the HBRA will be completed during future studies.

Resource Considerations

The PEL study considered concept-level impacts to natural, cultural, and socioeconomic resources as part of the alternatives screening process. The resources included in **Table 12** are anticipated to be directly affected by the proposed alternatives recommended for further study. Future stages of design will refine alternatives, conduct detailed environmental studies, and consider avoidance, minimization, and mitigation efforts.

Table 12: Resource Considerations

Table 12: Resource Considerations							
Resource	Existing Condition	Considerations					
Land Use	Located within Upper Delaware Scenic and Recreational River. Commercial campground and inner tube rental on east side, scattered residences on west side	Assessment of Conformance with the Upper Delaware Council/National Park Service Land and Water Use Guidelines. Evaluation of alternatives to minimize impacts to businesses and determine right-of-way requirements.					
Mobility	The bridge is currently closed to all users.	Continue to consider needs of bicyclists and pedestrians in future stages of design.					
Wetlands	Mapped wetlands are present within the project area.	Avoidance and minimization of impacts. Coordination with U.S. Army Corps of Engineers (USACE), Pennsylvania Department of Environmental Protection (PADEP) and New York State Department of Environmental Conservation (NYSDEC) for permitting and mitigation.					
Watercourses	The Delaware River is the main watercourse within the project area.	Avoidance and minimization of impacts. Coordination with USACE, PADEP and NYSDEC for permitting and potential mitigation.					
Wild and Scenic Rivers	The Delaware River is a federal Wild and Scenic River.	Continued consultation with National Park Service (NPS) regarding potential impacts and review of the project under the Wild and Scenic Rivers Act.					
Floodplains	The 100-year floodplain and floodway of the Delaware River is present.	Minimization of Impacts. Coordination with USACE, PADEP and NYSDEC for permitting.					
Threatened and Endangered Species	Mussel species regulated by the United States Fish and Wildlife Service (USFWS) are present within the Delaware River. Other state-listed species may be present.	Avoidance and minimization of impacts. Coordination with USFWS, Pennsylvania Fish and Boat Commission and NYSDEC regarding additional species, impacts and potential mitigation.					
Cultural and Historic Resources	The Skinners Falls Bridge and the Milanville Historic District are listed on the National Register of Historic Places. Archaeological potential is present along the Pennsylvania side of the river.	Continued coordination with consulting parties to minimize or mitigate project effects.					

Resource	Existing Condition	Considerations
Parks and Recreational Resources	Delaware Scenic and Recreational River. Commercial campground and kayak/tube rentals on east side, along with NYSDEC-owned Skinners Falls access area.	Assessment of conformance with the Upper Delaware Council/NPS Land and Water Use Guidelines. Coordination with NYSDEC regarding impacts to the access area. Evaluation of alternatives to minimize impacts to businesses.
Visual Resources	The existing bridge is visually striking, with a discrete viewshed established by natural features	Assess viewshed impacts and potential mitigation in coordination with the Pennsylvania Department of Transportation and the New York State Department of Transportation.
Emergency Services	Emergency response by the NPS and local first responders is impacted by lack of a functional crossing at this location	Continue coordination with first responders and the NPS.

7.2 Funding and Grants

As of the writing of this PEL study report, funding available for transportation projects in this region of Pennsylvania and New York is limited. Under the current JIBC Agreement, both states share the costs of repair or replacement of an existing bridge. Based on the current Wayne County, PA, Federal Fiscal Year 2023 TIP, no funding for fiscal year 2023 through fiscal year 2026 is shown for the Skinners Falls Bridge. Furthermore, the 12-year program only shows funding totaling \$13 million for construction in the period from 2031 to2035. The New York Regional STIP for Region 9 shows a total of approximately \$24 million in funding for both design and construction between fiscal year 2023 and fiscal year 2026.

Recognizing the limitations of the current funding programmed on the TIPs for each respective state, the project team undertook a funding scan to identify potential federal and state grants for the project. As a result of the Infrastructure Investment and Jobs Act (IIJA), increases in discretionary-transportation focused programs and grants are available, resulting in approximately \$100 billion in formulaic funding and more than \$180 billion in new discretionary funding. Several federal grant programs, including the FHWA's Bridge Improvement Program (BIP), FHWA's Federal Lands Transportation Program (FLTP), the USDOT's Rebuilding Infrastructure with Sustainability and Equity (RAISE), and the USDOT's Rural Surface Transportation Grant Program (RURAL), may be applicable for the project, as shown in **Table 13**. Many of these grant programs are competitive, and many also require benefit-cost analyses (BCAs) as part of grant applications for capital projects. The low traffic volumes on the Skinners Falls Bridge would result in a low BCA ratio, which would affect the bridge's selection for this type of funding.

Table 13: Potential Federal and State Funding Programs

Program Name	Issuing Agency	Potential	nd State Funding Pro Estimated	Minimum Match	Benefit-
		Applicant	Funding and	Requirements	Cost
			Average Past	·	Analysis
			Award (if		(BCA)
			available)		Required
Bridge Investment Program (BIP)	FHWA	State DOT's, County/local government	\$2.4 billion, past award range N/A	20% bridge project 50% large bridge project	Yes
Rebuilding American Infrastructure with Sustainability and Equity (RAISE)	U.S. Department of Transportation	State DOT's, County/local government	\$1.5 billion, typical award \$17 million	20% local (urban areas) 0% local (rural areas)	Yes
Rural Surface Transportation Grant Program (RURAL)	U.S. Department of Transportation	State DOT's, County/local government	\$300 million, typical award \$10 million	20% local for future eligible costs	Yes
Federal Lands Access Program (FLAP)	FHWA	State DOTs, Tribal Nations, local governments	\$1.30 billion, typical award \$260 million	PA 19.62% minimum match NY 19.90% minimum match	No
Area Development Program	Appalachian Regional Commission (ARC)	State/local government, non-profits	\$302 million (FY 2023), awards range \$100,000 to \$1.5 million	ARC share is 50% maximum	No
Keystone Historic Preservation Construction Grants	Pennsylvania Historic Preservation and Museum Commission	Local governments, historic preservation organizations	Maximum award: \$100,000	50/50 cash match in funds	No
Multimodal Transportation Fund (MTF) Program	Pennsylvania Department of Community and Economic Development	Municipalities, economic development organizations, businesses	Maximum award \$3 million	30% non-federal match required	No

As noted in **Table 13**, a BCA is required for many of the grants. A high-level BCA was prepared for the project to investigate the benefits conceptually versus the costs of the proposed project. The high-level BCA indicates a potential ratio of 1. A ratio of 1 indicates that the project is cost effective. However, for competitive grant programs, a ratio of 1.5 to 3 or above 3 is generally needed. Therefore, based on the amount of traffic that the bridge carried when it was last open

compared to the conceptual costs of the build alternatives, the results of the high-level BCAs for the Skinners Falls Bridge would likely not rank high in a competitive grant process.

7.3 Conclusion

The PEL study for the Skinners Falls Bridge was conducted in accordance with 23 United States Code 168 and 23 Code of Federal Regulations 450.212, which are federal regulations set out for FHWA. This PEL study has resulted in the following components that can be used in future studies:

- Development of a purpose and need statement
- Concept-level alternatives analysis
- Screening of concept-level alternatives with recommendations for dismissal of offline bridge replacement alternatives
- Selection of a range of alternatives recommended to be advanced for further study

This PEL study has recommended alternatives for the project that will be carried into future phases. As a planning study document, the conclusion of the PEL study may not directly lead into future phases. Although costs have been developed as part of this PEL study, they have been generated using concept-level information. Additional efforts will be required for the planning and programming of both federal and state funds to advance further studies associated with the alternatives identified within this PEL study.

8 References

AECOM. 2013. Skinners Falls Bridge SR 1002-651 over the Delaware River. Draft Structural Assessment Report.

AECOM. 2014. Skinners Falls Bridge SR 1002-651. Draft Feasibility Study Report.

AECOM. 2022. "Skinners Falls Bridge Project Purpose and Need Statement."

AECOM. 2022. "Skinners Falls Bridge Project. Planning and Environmental Linkages Study. Draft Purpose and Need Public Comment Response Report."

AECOM. 2023. Historic Bridge Rehabilitation Analysis Phase 1. SR 1002 (Skinners Falls Road) over Delaware River.

AECOM. 2023. Skinners Falls Bridge Funding Scan.

AECOM. 2023 (January). State Route 1002 over the Delaware River, Skinners Falls Bridge. Coordination Plan for Public and Agency Involvement.

Conference of Upper Delaware Townships and the National Park Service (COUP and NPS). 1986 (November). Final River Management Plan: Upper Delaware Scenic and Recreational River. https://upperdelawarecouncil.org/wpcontent/uploads/Upper Delaware River Management Plan 198 6 updated 2015.pdf.

Curtis, Mary. 1992. National Register of Historic Places Registration Form for Milanville Historic District. National Park Service, Narrowsburg, NY.

Federal Highway Administration and Federal Transit Administration (FHWA FTA). 2003. *Guidance on Purpose and Need.*

https://www.environment.fhwa.dot.gov/legislation/nepa/memo_purpose_need.aspx/

National Park Service (NPS). 2023. Upper Delaware Scenic and Recreational River. https://www.nps.gov/upde/index.htm.

NPS. 2023. Upper Delaware Scenic and Recreational River Management.

https://www.nps.gov/upde/learn/management/index.htm.

New York Natural Heritage Program. 2023. Online Conservation Guide for Shoreline Outcrop. https://guides.nynhp.org/shoreline-outcrop/.

New York State Department of Environmental Conservation (NYSDEC). Environmental Resource Mapper. https://gisservices.dec.ny.gov/gis/erm/.

Pennsylvania Department of Conservation and Natural Resources. Conservation Explorer. https://conservationexplorer.dcnr.pa.gov/.

Pennsylvania Department of Transportation (PennDOT). 2015 (January). *PennDOT Truss Maintenance Manual*. Revised.

https://www.penndot.pa.gov/ProjectAndPrograms/Cultural%20Resources/Documents/truss-maintenance-manual-rev-2015-01-09-incorporated-epds-bomo-bgad-comments.pdf.

PennDOT. 2020. Publication 319.

Sullivan County. 2015 (January). *Site Designs for Six River Access Points*. Prepared by NYSDEC. https://sullivanny.us/sites/default/files/departments/Planning/Final%20Report_edited_HighQualityForP rint.pdf.

Sullivan County. 2020. 2020 Comprehensive Plan.

https://sullivanny.us/Departments/PlanningEnvironmental/PlansandStudies/SullivanCounty2020ComprehensivePlan.

United States Census Bureau. 2021. Explore Census Data. American Community Survey, 2021. https://data.census.gov/.

U.S. Census Bureau. "Disability Characteristics." American Community Survey, ACS 5-Year Estimates Subject Tables, Table S1810, 2022,

https://data.census.gov/table/ACSST5Y2022.S1810?q=Disability&g=050XX00US42127_1400000US42127_960500

U.S. Census Bureau. "Poverty Status in the Past 12 Months." American Community Survey, ACS 5-Year Estimates Subject Tables, Table S1701, 2022,

https://data.census.gov/table/ACSST5Y2022.S1701?q=Poverty&g=050XX00US42127_1400000US421279 60500.

U.S. Census Bureau. "DISABILITY CHARACTERISTICS." American Community Survey, ACS 5-Year Estimates Subject Tables, Table S1810, 2018,

 $\frac{\text{https://data.census.gov/table/ACSST5Y2018.S1810?q=Disabled\&g=050XX00US36105_1400000US36105_952200.}{\text{production of the production o$

U.S. Census Bureau. "POVERTY STATUS IN THE PAST 12 MONTHS." American Community Survey, ACS 5-Year Estimates Subject Tables, Table S1701, 2018,

United States Fish and Wildlife Service (USFWS). Pennsylvania Bald Eagle Nesting Sites.

https://fws.maps.arcgis.com/apps/webappviewer/index.html?id=87ac96536654495b9f4041d81f75d7a.

Wayne County. 2010. Wayne County Comprehensive Plan Update.

https://waynecountypa.gov/206/2010-County-Comprehensive-Plan.

Wayne County Economic Development Corporation. 2020. Properties.

https://wayneeconomic.com/index.php/properties.

Appendix A: PEL Study Questionnaire Responses

Planning and Environmental Linkages Questionnaire Responses March 2024

Introduction

Per the April 5, 2011 directive from the Federal Highway Administration (FHWA), the Planning and Environmental Linkages "... questionnaire is intended to act as a summary of the Planning process and ease the transition from planning to a National Environmental Policy Act (NEPA) analysis. ... This questionnaire is consistent with the 23 CFR 450 (Planning regulations) and other FHWA policy on Planning and Environmental Linkage (PEL) process." The response to the PEL Questionnaire summarizes how PennDOT performed planning level analyses, developed project purpose and needs, developed a range of alternatives, screened those alternatives and recommend alternatives for further study. This PEL pertains to Pennsylvania State Route 1002¹ (Skinners Falls W Road) over Delaware River, located in Damascus Township Wayne County, Pennsylvania and the Town of Cochecton, Sullivan County, New York.

PEL Questionnaire

1. Background:

a. Who is the sponsor of the PEL study?

The Pennsylvania Department of Transportation (PennDOT) in cooperation with the New York Department of Transportation (NYSDOT) are the project sponsors and the FHWA is the lead federal agency for this PEL Study.

b. What is the name of the PEL study document and other identifying project information (e.g., sub-account or STIP numbers, long-range plan, or transportation improvement program years)?

The official PEL document is called the *SR 1002 (Skinners Falls W Road)* over Delaware River Planning and Environmental Linkages (PEL) Study. Skinners Falls W Road over the Delaware River is identified in:

- 2023 Wayne County 12-Year Program (2023-2034)
 - The Skinners Falls Road Bridge over the Delaware River is listed as MPMS # 9983 with funding in the 3rd four-year portion of the 12-year program (2023-2034). No funding is currently present on the Wayne County 2023-2026 program or the 2027-2030 program.
- 2023 NYSDOT Region 9 STIP
 - The Skinners Falls Road Bridge over the Delaware River is listed as # 975504 with funding present for FY 2024-FY2026.
- 2020 NYSDOT Region 9 STIP
 - The Skinners Falls Bridge PEL Study (PIN 980743) was included in the 2020 STIP. Funds were authorized prior to the 2023 STIP.
- c. Who was included on the study team?

Federal Highway Administration

Camille Otto – PA Deputy Division Administrator
Damaris Santiago – NY Deputy Division Administrator
Jonathan Crum – PA Team Leader, Planning and Environment

¹ Pennsylvania State Route 1002 is named Milanville Road on the Pennsylvania side. On the New York side it is named Skinners Falls W Road.

Ben Harvey- PA Environmental Protection Specialist
Tim O'Donoghue – NY Discretionary Grants Project Coordinator
Nicole McGrath – NY Community Planner
Megan Pulver – NY Environmental Protection Specialist
Veronica Feliciano – PA Transportation Engineer/Environment
Jennifer Crobak – PA Director, Planning, Environment, and Finance

Pennsylvania Department of Transportation

Bryon Ruhl – Natural Resource Specialist
Drew Ames – Division Chief
Kevin Mock – Archaeology Supervisor
Kris Thompson-Above-Ground Cultural Resources Supervisor
Heather Gerling-District 4 Architectural Historian
Susan Hazelton- District 4 Assistant District Executive-Design
Amy Lolli- District 4 Project Manager
Gerard Babinski- District 4 Bridge Engineer
Chris Tomaszewski- District 4 Portfolio Manager
Greg Augustine- District 4 Environmental Manager

New York State Department of Transportation

Chris Klein- Regional Local Projects Liaison Kris Gilbert- Regional Landscape Architect Kyle Somerville- Region 9 Cultural Resources Specialist Peter Dunleavy- Director Landscape Architecture Bureau Jake Hamlin- NYSDOT Region 9 Structures Engineer Ed Mall- NYSDOT Region 9 Sullivan County Resident Engineer

Project Design and Environmental Team

Lisa Brozey- Project Manager- AECOM
Dan Radle- Deputy Project Manager- Structures Lead- AECOM
Dave Semple- Civil Lead- AECOM
Steve Wittig- Environmental Planner- AECOM
Kate Farrow NEPA Support- NTM
Gretchen Yarnall- NEPA Support- NTM

d. Provide a description of the existing transportation facility within the corridor, including project limits, modes, functional classification, number of lanes, shoulder width, access control and type of surrounding environment (urban vs. rural, residential vs. commercial, etc.)

The PEL study area is located in Damascus Township, Wayne County, PA and in the Town of Cochecton, Sullivan County, NY. SR 1002 is the main roadway within the project study area, which crosses the Delaware River via a 466'6" long, two span Baltimore Through Truss bridge. The existing bridge is a single lane with timber deck and timber running boards. The study area extends from the river west towards the village of Milanville on the Pennsylvania side and extends from the river east to NY 97 on the New York side. The study area extends approximately 1,400 ft upstream and 1,100 ft downstream of the existing bridge.

SR 1002 – Calkins Road is a rural local road with a 22-foot wide unstriped bituminous travelway. SR 1017 – River Road is a rural local road with a 16-foot wide unstriped bituminous

travelway. On the NY side, Skinners Falls W Road, is a rural minor collector road consisting of an unstriped 22-foot wide bituminous travelway. As these are all local roads, no access control is present. The study area is rural with scattered residential dwellings. A campground is present in the northeast quadrant, and a public boat launch is present in the southeast quadrant.

e. Provide a brief chronology of the planning activities (PEL study) including the year(s) the studies were completed.

Prior to initiation of the PEL Study, several studies and improvements were conducted. These included the following activities:

Studies:

Draft Structural Assessment: A Draft Structural Assessment Report (SAR) was prepared in 2013 and included an in-depth inspection, calculated load ratings and rehabilitation recommendations. The SAR also included non-destructive testing (NDT) and materials testing of the structure.

Draft Feasibility Study: A Draft Feasibility Study Report was prepared in 2014 and included an assessment of the potential for the existing bridge to be rehabilitated to a 4, 7 and 10-ton weight limit, as well as a potential replacement alternative. This report was not finalized.

PEL Study Initiation:

The PEL study was initiated in 2021. Initial activities consisted of the development of the project purpose and needs, along with public and agency outreach to solicit feedback regarding the purpose and needs. The project purpose and needs were finalized in June 2022. In 2023, a Phase 1 Historic Bridge Rehabilitation Assessment (HBRA) was performed to evaluate the load carrying capacity of the bridge and whether the bridge could be rehabilitated to the Secretary of Interior's *Standards for Rehabilitation*.

Bridge Repairs and Rehabilitations:

1974-1975 Bridge rehabilitation: The plans for this rehabilitation were prepared in 1971. Activities performed on the bridge for this rehabilitation consisted of tightening truss turnbuckle members, heat shortening, retrofitting diagonal channel member webs, replacing timber deck, adding rock protection, repointing masonry, resetting expansion bearings, cleaning, and painting.

1986 Bridge Rehabilitation:

A second rehabilitation occurred in 1986. Activities performed on the bridge for this rehabilitation consisted of reinforcing top plates, heat shortening, replacing diagonal built up member bearing plates, replacing mid height vertical members and one decorative railing, replacing the timber deck, strengthening floor beams, replacing ten stringers, adding guiderail, cleaning, and painting.

2010 Emergency Repair:

An emergency repair project consisting of portal member repairs was conducted.

2012 Emergency Repair:

An emergency repair project consisting of replacing deteriorated eyebar hangers with 7/8" threaded rods was conducted.

Following an in-depth inspection and ratings analysis of the bridge, insufficient ratings resulted in mandatory temporary closures of the bridge and subsequent emergency repairs.

2013 Emergency Repair:

An emergency repair consisting of bracing of stringers at floor beams, abutments and pier, replacing 43 of 246 stringers, strengthening of eight floor beams, repairing one floor beam connection to truss lower chord, cleaning and painting of lower chord eyebars at the north truss line near the Pennsylvania abutment. This emergency repair was necessary to reopen the bridge to traffic.

2016 Emergency Repair:

An emergency repair consisting of replacing missing pin caps, replacing select U-bolts at floorbeam to truss lower chord connection, replacing truss diagonal U8-M9, Replacing select timber running boards, replacing 44 of 246 stringers and the installation of headache bars.

2019:

The bridge was closed following a customer complaint and subsequent PennDOT District Bridge Unit inspection which identified extensive timber deck and lateral truss bracing deterioration. The bridge was closed to all traffic including bicyclists and pedestrians.

f. Are there recent, current, or near future planning studies or projects in the vicinity? What is the relationship of this project to those studies/projects?

There are no funded recent, current, or near future planning studies in the vicinity. There are two ongoing transportation projects within the vicinity of the Skinners Falls Bridge. The River Road Bridge (SR 1004) over Calkins Creek superstructure replacement project is approximately 0.4 miles northwest of the Skinners Falls bridge and the Calkins Road Bridge (SR 1002) over the South Branch of Calkins Creek bridge replacement project is approximately 0.7 miles west. Both projects are in the preliminary engineering stage.

2. Methodology used:

a. Did you use NEPA-like language? Why or why not?

Yes, NEPA-like language was utilized while preparing the SR 1002 Over the Delaware River PEL Study to support future stages of project development.

b. What were the actual terms used and how did you define them? (Provide examples or list)

The PEL Report provided a Glossary of Terms that provided key terms along with a definition used throughout the PEL Study. Examples of terms in the glossary include:

- **Historic Resource:** A building, structure, site, district, or object which is significant in American history, architecture, engineering, and culture.
- Resource Agency: A group of federal and state agencies or commissions which have
 various regulatory, jurisdictional, and/or administrative responsibilities in a variety of
 subject areas that are part of the Transportation Program Development and Project
 Delivery Process. These agencies and commissions are involved in participating in project
 meetings, reviewing and evaluating PennDOT studies, commenting on documents, and
 granting certain approvals.
- **Need:** Describes the key problem(s) to be addressed by a proposal/project and, to the extent possible, explains the underlying causes of those problems. The need provides the

- factual foundation for the statement of project purpose. A need for a proposal/project is a tangible, fact-based problem.
- **Purpose**: A broad statement of the overall intended objective to be achieved by a proposed transportation improvement. A proposal's purpose is an overarching statement as to why the proposal is being pursued and the objectives that will be met to address the transportation problem or deficiency.

c. How do you see these terms being used in NEPA documents?

The terms used in the PEL Study are terms that are used in NEPA documents. As such they are consistent with current guidance and regulations. For example, the alternatives recommended for future study in this PEL may be advanced into future studies pending the programming of additional funding.

- d. What were the key steps and coordination points in the PEL decision-making process? Who were the decision-makers and who else participated in those key steps? The PEL Study included a six-step process:
 - Step 1: Collected background information, solicited public and agency input and developed the project purpose and needs.
 - Step 2: Developed a range of alternatives to be studied in the PEL.
 - Step 3: Prepared conceptual level engineering analysis and Phase 1 Historic Bridge Rehabilitation Analysis to investigate existing bridge capacity alternatives from an engineering perspective.
 - Step 4: Evaluated a range of alignment alternatives based on conceptual level engineering and anticipated environmental, socioeconomic, and cultural resources impacts.
 - Step 5: Identified alternatives recommended to be advanced for further study.
 - Step 6: Compiled PEL study and obtain approvals from FHWA.

Public and agency engagement extended throughout the entire PEL process. Engagement took many forms throughout the PEL Study including a website, electronic mailing list, public meetings, public officials' meetings, and resource agency coordination meetings. Five Project Advisory Committee (PAC) meetings, five Agency Coordination Meetings (ACM) and two public meetings were held. These meetings occurred at major milestones in the PEL process.

Decision-makers included in the PEL Study process included PennDOT, NYSDOT, and FHWA with additional input from participating and cooperating agencies and the public. Cooperating agencies provided consensus on study purpose and needs, range of alternatives to be considered in the PEL, and alternatives to be advanced for further study.

e. How should the PEL information be presented in NEPA?

The SR 1002 over the Delaware River PEL Study would be discussed and summarized in future studies. The PEL Study identified and evaluated preliminary alternatives and provides supporting documentation for the identification, avoidance, and minimization of impacts by the proposed project. It also provides a foundation for continued public and agency involvement in

future studies.

3. Agency Coordination:

a. Provide a synopsis of coordination with Federal, tribal, state and local environmental, regulatory and resource agencies. Describe their level of participation and how you coordinated with them.

PennDOT holds monthly commonwealth-wide ACMs and field views for transportation projects and studies. Federal and state resource agencies have a standing invitation to the ACMs. For the PEL Study, special invitations to attend the ACM were provided to the federal, state and local agencies in NY and PA as well as federally recognized Tribal Nations. A total of 5 online ACMs were held during the PEL process, from 2021 to 2024. Additionally, a field view and special meetings were held with the NPS to discuss agency concerns. The lead federal agency for the PEL Study is the FHWA.

Cooperating Agencies

oooporating / tgonoloo		
National Park Service	•	PA Department of Environmental Protection
U.S. Army Corps of Engineers	U.S. Environmental Protection Agency	U.S. Fish & Wildlife Service

Participating Agencies

. a		
Damascus Township	Delaware Tribe of Indians,	NY State Historic
	Oklahoma	Preservation Office
PA Department of	PA Fish & Boat Commission	Pennsylvania Historical and
Conservation & Natural		Museum Commission
Resources		(PHMC)
Stockbridge-Munsee	Wayne County Conservation	
Community, Wisconsin	District	

Consensus was sought and obtained from cooperating agencies during the ACM meetings at several key points in the PEL Study process. Participating agencies were presented with the same information as the Cooperating Agencies and could provide input at or immediately following the ACM.

b. What transportation agencies (e.g. for adjacent jurisdictions) did you coordinate with or were involved during the PEL study?

The transportation agencies involved in the PEL Study were PennDOT, the lead state agency, and FHWA, the lead federal agency. Per the Joint Interstate Bridge Commission Agreement between New York and Pennsylvania, ten bridge crossings along the upper Delaware are jointly managed by both states, with each state leading efforts on 5 of the bridges. The efforts on the SR 1002 over the Delaware River bridge are led by PennDOT. The cost for the PEL is paid for by both New York and Pennsylvania. PennDOT and NYSDOT each paid for 50 percent of the cost of the PEL.

Additionally, coordination was also completed with the local municipalities, who are part of the PAC, throughout the PEL process.

c. What steps will need to be taken with each agency during NEPA scoping? Coordination with each of these entities would continue during future studies once a project is identified.

4. Public coordination:

a. Provide a synopsis of your coordination efforts with the public and stakeholders.

<u>Study Website</u>: A study specific website (https://www.penndot.pa.gov/RegionalOffices/district-4/PublicMeetings/Wayne%20County/Pages/Skinners-Falls-Bridge-Project.aspx) was developed to keep the public informed during the study. The website includes general information on the project, including status updates, relevant documents, study area maps, public and agency outreach information, and meeting slides.

A brief description of the Skinners Falls Bridge Project can also be found on the NYSDOT Region 9 webpage. The link can be found at: https://www.dot.ny.gov/portal/pls/portal/MEXIS_APP.DYN_PROJECT_DETAILS.show?p_arg_names=p_pin&p_arg_values=975504.

<u>Public Meeting:</u> Since the PEL Study was initiated, one public meeting was held on March 30, 2021. The meeting was held in a virtual meeting format with participants logging in via Microsoft Teams or dialing in by phone. There were approximately 145 people recorded as attending the meeting.

<u>Public Surveys:</u> Immediately following the virtual public meeting held March 30, 2021, a project survey was conducted to capture public feedback on transportation needs and data on how the public used the bridge prior to its closure.

<u>Project Advisory Committee</u>: The Project Advisory Committee is comprised of major stakeholders who represent the needs and priorities of the community. PAC communication points are summarized in the table below.

Coordination Point	Date of Coordination	Information Presented/Discussed
PAC #1	February 22, 2021	PEL Study Initiation and Discussion of Needs
PAC #2	September 23, 2021	PEL Study Update
PAC #3	January 19, 2023	Public and Agency Coordination Plan PEL Study Update Final Purpose and Needs Statement
PAC #4	May 24, 2023	Result of Phase I Alternatives Assessment
PAC #5	February 28, 2024	Alternatives to be advanced for further study

5. Purpose and Needs for the PEL study:

a. What was the scope of the PEL study and the reason for completing it?

This PEL Study was conducted to identify the project purpose and needs, develop and screen preliminary alternatives and perform preliminary studies to evaluate the potential for and challenge of any future project and informing future studies.

b. Provide the purpose and needs statement, or the corridor vision and transportation goals and objectives to realize that vision.

The purpose of the project is to provide a safe and efficient crossing of the Delaware River at Skinners Falls for cars, trucks, trailers, emergency response vehicles, bicyclists, and pedestrians.

Project needs for the Skinners Falls Bridge project consist of the following:

<u>Project Need 1:</u> The Skinners Falls Bridge is currently closed to traffic due to its condition, which limits efficient access for residents, businesses, and recreational users.

<u>Project Need 2:</u> River rescue is negatively affected by the absence of a functional bridge in the vicinity of Skinners Falls.

<u>Project Need 3:</u> Fire and medical emergency response are delayed due to the lack of a crossing at Skinners Falls

<u>Project Need 4:</u> The Skinners Falls Bridge does not provide adequate accommodations for pedestrians, bicyclists, and recreational users in the area.

c. What steps will need to be taken during the NEPA process to make this a project-level purpose and needs statement?

The purpose and needs developed for the PEL Study was intended to be directly transferable to the purpose and needs statement used for future studies. It is anticipated that the supporting documentation will be updated with new or additional information during the future phases of the project.

- 6. Range of alternatives: Planning teams need to be cautious during the alternative screen process; alternative screening should focus on purpose and needs/corridor vision, fatal flaw analysis, and possibly mode selection. This may help minimize problems during discussions with resource agencies. Alternatives that have fatal flaws or do not meet the purpose and needs/corridor vision will not be considered reasonable alternatives, even if they reduce impacts to a particular resource. Detail the range of alternatives considered, screening criteria, and screening process, including:
 - a. What types of alternatives were looked at? (Provide a one or two sentence summary and reference document.)

A total of seven alternatives grouped into 3 categories were considered in this PEL Study:

No-Build

Do Nothing: Under this alternative, no maintenance or rehabilitation work would be performed on the bridge. The bridge would remain closed to all traffic. Due to continued deterioration, the

bridge would remain a serious safety concern.

<u>Removal/Demolition:</u> This alternative results in the demolition and scrapping of the bridge. Under this alternative a future crossing at this location would not be present

<u>Removal/Relocation/and Reuse:</u> This alternative results in the careful disassembly, storage, and re-use of the bridge in a separate location. Under this alternative, a future crossing at this location would not be present.

<u>Rehabilitation:</u> Traditional Rehabilitation (4, 7, 10-ton): The existing bridge would be rehabilitated in accordance with the Secretary of Interior's *Standards for Rehabilitation*.

<u>Non-SOI Compliant Rehabilitation:</u> A new superstructure and substructure would be constructed on the same alignment. The existing trusses would be repaired and reused as decorative elements on the outside of the new superstructure. Strengthening and replacement of existing truss elements would be required.

Full Replacement:

Online: A new bridge on the same alignment as the existing bridge would be constructed. The existing bridge would need to be removed to make room for the new bridge.

Offline: A new bridge on a different alignment would be constructed. The existing bridge would need to be removed to maintain the number of bridges required as per the current Joint Interstate Bridge commission agreements.

These alternatives were screened on their ability to meet the purpose and needs, conceptual engineering designs, and minimizing environmental impacts. See Section 6 of the SR 1002 over Delaware River PEL study.

b. How did you select the screening criteria and screening process?

Overall, the screening criteria were selected based on evaluation of conceptual engineering practices, an evaluation of existing environmental and socioeconomic resources, construction costs, lifecycle costs and the ability to meet the project purpose and needs.

Screening of alternatives took place in one phase. Conceptual level engineering was performed on each alternative. Each alternative was then evaluated based on impacts to environmental, socioeconomic, and historic resources. As part of the alternatives screening, a Phase 1 Historic Bridge Rehabilitation Analysis (HBRA) was performed to evaluate the potential for rehabilitation compliant with Secretary of Interior's (SOI) *Standards for Rehabilitation*. The results of the alternative screening are presented in the PEL Report.

c. For alternative(s) that were screened out, briefly summarize the reasons for eliminating the alternative(s). (During the initial screenings, this generally will focus on fatal flaws.)

The offline replacement alternative was not recommended for further study during the PEL. The offline replacement alternative included a total of three potential alignments: one downstream and two upstream of the existing bridge. These alternatives were not recommended due to the significant environmental impacts including watercourse, floodway, threatened and endangered species and business impacts. Additional considerations included

the approach roadway costs and right-of-way impacts associated with these alternatives. Consensus from resource agencies regarding the dismissal of the offline replacement alternatives was obtained during the ACM and PAC meetings in May 2023.

d. Which alternatives should be brought forward into NEPA and why?

As part of the screening process, a range of alternatives was determined to be suitable to be progressed for future study. Future studies will further evaluate the feasibility of these alternatives from an engineering, environmental, and funding perspective.

No-Build Do Nothing:

- Carried forward as a baseline alternative for future evaluation
- Bridge continues to deteriorate and does not provide a functional crossing

Removal/Demolition

- Low costs
- Minimizes impacts to environmental resources, except to Section 106 resources
- Does not provide a functional crossing

Removal/ Relocation and Reuse

- Low costs
- Potential reuse of the bridge offsite as part of the historic resource mitigation
- Minimizes impacts to environmental resources, except to Section 106 resources
- Does not provide a functional crossing

Traditional Rehabilitation to 4, 7, and 10 tons

- Minimizes impacts to cultural resources as rehabilitation is performed according to SOI standards.
- Minimizes impacts to environmental resources as compared to replacement alternatives
- Provides a functional crossing
- The range of construction and lifecycle costs are moderate

Non-SOI Compliant Rehabilitation:

- Minimizes impacts to environmental resources as compared to replacement alternatives
- Provides a functional crossing
- Provides longer service life of a modern superstructure while using truss members as a decorative element
- The range of construction costs are high and the lifecycle costs are moderate

Full Replacement

- Minimizes impacts to environmental resources as compared to offline replacement
- Provides a functional crossing
- Provides longest service life
- A wide range of construction costs based on structure type with moderate lifecycle and mitigation costs

e. Did the public, stakeholders, and agencies have an opportunity to comment during this process?

The project website (https://www.penndot.pa.gov/RegionalOffices/district-4/PublicMeetings/Wayne%20County/Pages/Skinners-Falls-Bridge-Project.aspx) provided the public with an opportunity to provide comments throughout the duration of the study via a project specific email address and phone number. A Public survey was conducted in 2021 as part of the development of the project purpose and needs. Stakeholder interviews with National Park Service, emergency responders and local businesses were conducted. Agencies have been briefed as part of regular Agency Coordination meetings which were held throughout the Study.

- f. Were there unresolved issues with the public, stakeholders, and/or agencies? During the PEL process, public and agency input was obtained and considered at specific points. Public and agency input was solicited and considered during:
 - · Identification of purpose and needs
 - Preparation of the purpose and needs,
 - Development of alternatives, and
 - Alternatives advanced for future study.

A summary of public and agency involvement is documented in the PEL Report. Additional future studies to consider public and agency concerns, as well as further studies to evaluate alternatives will be conducted. As part of these additional studies, continued efforts to refine the engineering design, avoid and minimize impacts, and identify potential mitigation will occur.

There is strong support for a crossing at this location, with interest for the ability of the structure to provide access for emergency services. Public comments showed strong support for rehabilitation because of the historic significance and aesthetics of the project area.

7. Planning assumptions and analytical methods:

- a. What is the forecast year used in the PEL study? n/a
- What method was used for forecasting traffic volumes?
 Because the PEL is focused on the Skinners Falls Bridge and immediately adjoining

approaches, traffic volume forecasting was not performed.

c. Are the planning assumptions and the corridor vision/purpose and needs statement consistent with each other and with the long-range transportation plan? Are the assumptions still valid?

This project is not a corridor project and is limited to the vicinity of the existing Skinners Falls Bridge. In coordination with NYSDOT, planning assumptions developed by PennDOT directly informed the project purpose and needs and alternatives considered for this project. These assumptions are consistent with the existing NYSDOT and PennDOT Transportation Improvement Programs (TIP's)/12-year plans for each state. As of the writing of this PEL, the transportation assumptions included in the TIP's/12-year plans for each state, as well as the current legislative framework for the Joint Interstate Bridge Commission are consistent the documentation included in the PEL.

d. What were the future year policy and/or data assumptions used in the transportation planning process related to land use, economic development, transportation costs, and network expansion?

The PEL assumed the continued legislative framework of the Joint Interstate Bridge Commission, as well as cost estimates for construction and lifecycle costs as based on current industry trends and professional judgement. The PEL assumed no major transportation network expansion or significant changes in land use within the project study area.

- 8. Environmental resources (wetlands, cultural, etc.) reviewed. For each resource or group of resources reviewed, provide the following:
 - a. In the PEL study, at what level of detail was the resource reviewed and what was the method of review?

Environmental features in the study area were identified through secondary sources, select site reconnaissance, coordination with government agencies and private organizations, and outreach to the public. These features were mapped using a Geographic Information Systems (GIS) database. Environmental resources identified within the study area included:

Natural Resources – watersheds, watercourses, wetlands, floodplains, terrestrial habitat resources, and Federal and State Threatened and Endangered (T&E) Species and their associated habitat.

Cultural Resources – historic districts and historic properties listed in or determined eligible for listing in the National Register for Historic Places.

Socioeconomic Resources – residential neighborhoods, land use development, community facilities including Fire, Emergency Medical Systems (EMS) and Police facilities, medical facilities, parks, and recreation areas. NPS Upper Delaware Scenic and Recreational River designation and Wild and Scenic Designation.

b. Is this resource present in the area and what is the existing environmental condition for this resource?

Resource	Existing Condition	Considerations
Land Use	Located within Upper Delaware Scenic and Recreational River. Commercial campground and inner tube rental on east side, scattered residential residences on west side	Assessment of Conformance with the Upper Delaware Council/NPS Land and Water Use Guidelines. Evaluation of alternatives to minimize impacts to businesses and determine right-of-way requirements.
Mobility	The bridge is currently closed to all users.	Continue to consider needs of bicyclists and pedestrians in future stages of design.
Wetlands	Mapped wetlands (PUB ponds) are present within the project area	Avoidance and minimization of impacts. Coordination with USACE, PADEP and NYSDEC for permitting and mitigation.
Watercourses	The Delaware River is the main watercourse within the project area.	Avoidance and minimization of impacts. Coordination with USACE, PADEP and NYSDEC for permitting and potential mitigation.

Resource	Existing Condition	Considerations
	The Delaware River is a Federal Wild and Scenic River.	Continued consultation with NPS regarding potential impacts and review of the project under the Wild and Scenic River Act.
Floodplains	The 100-year floodplain and floodway of the Delaware River is present	Minimization of Impacts. Coordination with USACE, PADEP and NYSDEC for permitting.
Endangered Species	USFWS regulated mussel and bat species are potentially present within the study area. Other state listed species may be present.	Avoidance and minimization of impacts. Coordination with USFWS, PFBC and NYSDEC regarding additional species, impacts and potential mitigation.
Resources	NRHP-Listed. Archaeological	Continued coordination with PennDOT, NYSDOT, NPS, PHMC and NYSHPO regarding minimization of resource effects and potential mitigation.
Parks and Recreational Resources	Delaware Scenic and Recreational River. Commercial campground and inner tube rental on east side, along with NYSDEC owned Skinners Falls access area.	Assessment of Conformance with the Upper Delaware Council/NPS Land and Water Use Guidelines. Coordination with NYSDEC regarding impacts to the access area. Evaluation of alternatives to minimize impacts to businesses.
Visual Resources	The existing bridge is visually striking, with a discrete viewshed established by natural features	Assess viewshed impacts and potential mitigation in coordination with PennDOT and NYSDOT.
Emergency Services	Emergency response by NPS and local first responders is impacted by lack of a functional crossing at this location	Continue coordination with first responders and NPS.

c. What are the issues that need to be considered during NEPA, including potential resource impacts and potential mitigation requirements (if known)?

See the table above containing resource-specific considerations. Detailed field investigations will be conducted to confirm, refine, and update the secondary source preliminary environmental resource information collected during the PEL Study including perform threatened and endangered species surveys, assess potential impacts to groundwater resources; assess floodplain impacts, conduct archaeological resource surveys; and assess potential effects on historic properties and districts. Mitigation commitments will be identified to mitigate any unavoidable environmental impacts.

d. How will the planning data provided need to be supplemented during NEPA? The planning-level information and data gathered during the PEL Study will be confirmed, refined, and/or updated based on additional investigations and studies performed during future phases of a project. The additional resource information will then be used as part of an evaluation of alternatives included during future phases of a project.

9. List environmental resources you are aware of that were not reviewed in the PEL study and why. Indicate whether or not they will need to be reviewed in NEPA and explain why.

The PEL Study did not investigate in detail archaeological resources, visual impacts, noise analysis, air quality analysis, or indirect or cumulative assessment of impacts as the alternatives were not developed with sufficient engineering detail to perform resource-specific studies. These resources will be assessed in more detail in future studies to assess impacts.

10. Were cumulative impacts considered in the PEL study? If yes, provide the information or reference where the analysis can be found.

Indirect and cumulative impacts were not considered in the PEL Study and will be studied during future phases.

11. Describe any mitigation strategies discussed at the planning level that should be analyzed during NEPA.

Conceptual level alternatives to avoid and minimize impacts to resources were evaluated as part of the development of the build alternatives. Several off-line alternatives were not recommended for further study as a result of the impacts associated with these build alternatives. Further refinements to project impacts are anticipated during future phases. Mitigation strategies will be further investigated and coordinated with the appropriate agencies during the future phases to mitigate unavoidable impacts.

12. What needs to be done during NEPA to make information from the PEL study available to the agencies and the public? Are there PEL study products which can be used or provided to agencies or the public during the NEPA scoping process?

The existing website will house the PEL report, appendices, supporting information, and public/agency meeting materials. It is anticipated that the existing website will be maintained and will remain the project site through future studies associated with the project. As a result, the information on the website will continue to remain available to the agencies and public. It is anticipated that this information will also be used as part of the future studies.

13. Are there any other issues a future project team should be aware of?

- e. Examples: Controversy, utility problems, access or ROW issues, encroachments into ROW, problematic landowners and/or groups, contact information for stakeholders, special or unique resources in the area, etc.
 - Threatened and Endangered Species USFWS indicated the project area contains protected mussel species.
 - Potential Project Controversy there is potential controversy associated with this project, especially as it pertains to build options which do not result in the preservation of the existing historic bridge.
 - Agency Coordination and Permitting compliance with the Federal Wild and Scenic River Act, as well as compliance with the Upper Delaware Management Plan, both of which are administered by the National Park Service will be required.
 - Funding funding to advance the project has not been secured at the time of the PEL study.

Appendix B: Glossary

Glossary

Alternative: One of a number of specific transportation improvement proposals, alignments, options, design choices, etc., in a study. Following detailed analysis, one improvement alternative is chosen for implementation.

Average Daily Traffic Volumes (ADT): The total traffic volume during a given time period in whole days (24-hour periods), greater than one day and less than one year, divided by the number of days in that time period.

Cultural Resource: A broad term that is used to cover architectural, cultural, and archaeological resources. Cultural resources include bridges, buildings, archeological sites, cemeteries, sacred or religious landmarks, agricultural sites and landscapes, and historical objects such as sculptures and roadside markers.

Federal Highway Administration(FHWA): An agency of the U.S. Department of Transportation responsible for carrying out federal highway and transportation mandates through a network of several regional offices and a division office in each state.

Floodplain: The lands adjoining a river or stream that have been or may be expected to be inundated by flood waters in a 100-year frequency flood. (PA Chapter 105.1 Definitions)

Geographic Information System (GIS): A computer-based system that provides users with the tools to visualize, question, analyze, and interpret data to understand relationships, patterns, and trends within geographic space.

Historic District: A concentration or group of sites, buildings, structures, or objects that are linked through shared history or aesthetics.

Historic Resource: A building, structure, site, district, or object which is significant in American history, architecture, engineering, and culture.

Impacts: Positive or negative effects upon the natural or human environment resulting from transportation projects

Mitigation measures: Specific design commitments made during the environmental evaluation and study process that serve to moderate or lessen impacts deriving from the proposed action. These measures may include planning and development commitments, environmental measures, right-of-way improvements, and agreements with resource or other agencies to effect construction or post construction action.

National Environmental Policy Act of 1969 (NEPA): The federal law that requires the preparation of an environmental impact statement (EIS), environmental assessment (EA), or categorical exclusion (CE) for undertakings using federal funds that may have significant impacts. To comply with NEPA, a process has been developed by PennDOT to address all potential environmental, social, cultural and economic impacts of a proposed highway project before decisions are reached on design. Public involvement is an integral component of the NEPA process.

National Historic Preservation Act of 1966 (NHPA) (Section 106): This act requires federal agencies to consider the effects on historic properties of projects they carry out, assist, fund, permit, license, or approve throughout the country. If a federal or federally-assisted project has the potential to affect historic properties, a Section 106 review will take place.

National Register of Historic Places (NRHP): The official national list of historic buildings, districts, sites, structures, and objects worthy of preservation. It was established as part of the National Historic Preservation Act of 1966 and is overseen by the National Park Service.

Natural Resources: Land, fish, wildlife, air, water, and other natural assets belonging to, maintained by, or otherwise regulated by federal, state, or local governments.

Need: Describes the key problem(s) to be addressed by a proposal/project and, to the extent possible, explains the underlying causes of those problems. The need provides the factual foundation for the statement of project purpose. A need for a proposal/project is a tangible, fact-based problem.

New York State Department of Transportation (NYSDOT): NYSDOT oversees transportation in the State of New York and is a partner agency for this project.

Pennsylvania Department of Transportation (PENNDOT): PennDOT oversees transportation in the Commonwealth of Pennsylvania. For this study, PennDOT will act as the lead state agency.

Planning and Environmental Linkages Study (PEL): A PEL is a high-level, early-planning study process that represents an approach to transportation decision making that considers environmental, community and economic goals early in the planning stage of a project. Decisions made during the PEL study will be advanced through project development, including the NEPA, design and construction phases.

Public Involvement: Coordination events and informational materials geared at encouraging the public to participate in the Transportation Program Development and Project Delivery Process. A successful public information plan facilitates the exchange of information among project sponsors and outside groups and the general public, and includes meetings, surveys, committees, presentations, etc.

Purpose: A broad statement of the overall intended objective to be achieved by a proposed transportation improvement. A proposal's purpose is an overarching statement as to why the proposal is being pursued and the objectives that will be met to address the transportation problem or deficiency.

Regulatory Agency: An agency empowered to issue permits or recommend approval or denial of a permit.

Resource Agency: A group of federal and state agencies or commissions which have various regulatory, jurisdictional, and/or administrative responsibilities in a variety of subject areas that are part of the Transportation Program Development and Project Delivery Process. These agencies and commissions are involved in participating in project meetings, reviewing and evaluating PennDOT studies, commenting on documents, and granting certain approvals.

Right -of-Way (ROW): Land, property, or interest therein acquired for and devoted to transportation purposes, including construction, maintenance, operations, and protection of a facility.

Planning and Environmental Linkages (PEL) Study SR 1002 (Skinners Falls W Road) over Delaware River Damascus Township, Wayne County, PA Town of Cochecton, Sullivan County, NY

Threatened or endangered species (T&E): Threatened or Endangered species are those plants and animals that are likely to become endangered within the foreseeable future throughout all or a significant portion of its range or have become so rare they are in danger of becoming extinct.

Wetland: Areas that are inundated or saturated by surface water or groundwater at a frequency and duration sufficient to support, and that under normal circumstances do support, a prevalence of vegetation typically adapted for life in saturated soil conditions, including swamps, marshes, bogs, and similar areas.

Appendix C: Final Purpose and Need Document

May 2022 Agreement: E02445
MPMS: 9983

Skinners Falls Bridge Project Purpose and Need Statement

Introduction/Background

Pennsylvania State Route (SR) 1002 over the Delaware River (Skinners Falls Bridge) is a single lane, two-span, Baltimore through truss bridge connecting Wayne County, Pennsylvania (PA) on the west side and Sullivan County, New York (NY) on the east side. The bridge was constructed in 1902 and is owned by the New York-Pennsylvania Joint Interstate Bridge Commission. The Joint Interstate Bridge Commission was established by the State of New York Senate and Assembly through the Act approved May 11, 1916, Chapter 506, Laws of 1916 and the Commonwealth of Pennsylvania General Assembly by the Act approved July 25, 1917, P.L. 1180 (as amended by Act No. 169 approved December 19, 1975). The Joint Interstate Bridge Commission is responsible for the maintenance, repair, or rebuilding of the Skinners Falls Bridge and nine other bridges in the Upper Delaware region.

Major rehabilitations of the Skinners Falls Bridge were undertaken in 1971 and again in 1986. Emergency repairs were completed on the bridge in 2010, 2013, and 2016. The bridge has been closed to traffic since October 2019. The bridge, originally constructed with a nine-ton load capacity, had been posted for a four-ton capacity since 2013.

The Skinners Falls Bridge has cultural significance to the local community and larger historic preservation community. It is listed on the National Register of Historic Places (NRHP) and is a contributing resource to the NRHP-listed Milanville, PA Historic District. It is also within the Upper Delaware Scenic and Recreational River, designated as a National Park Service (NPS) unit in 1978. The NPS considers this bridge a contributing element to the Cultural Outstandingly Remarkable Value for the Upper Delaware Scenic and Recreational River. Coordination with consulting parties, the State Historic Preservation Offices, and NPS will occur throughout the project development process. The Pennsylvania Department of Transportation (PennDOT) and New York State Department of Transportation (NYSDOT) will strive to avoid impacts to the bridge. If avoidance is not possible, minimization and mitigation of cultural and environmental impacts will be implemented in accordance with the applicable environmental laws.

At this point in the development process, PennDOT is establishing the purpose and need for this transportation improvement project in conjunction with NYSDOT and Federal Highway Administration (FHWA). The following purpose (an overarching statement of why the state departments of transportation are pursuing the project) and needs (tangible, fact-based transportation problems) were established in accordance with the guidelines of PennDOT Publication 319 Needs Study Handbook¹ and the Guidance on Purpose and Need², published jointly by the FHWA and Federal Transit Administration (FTA). Supporting technical data is in the project's technical file.

An online public meeting was held on March 30, 2021, which 143 people attended and shared questions and comments. In conjunction with the presentation, a project survey was conducted between March 31, 2021 through June 1, 2021 to capture public feedback on transportation needs and data on how the public used the bridge prior to closure. Public comments were also received through e-mail, mail, and phone. The survey results and public comments were incorporated into the project needs.

Purpose

The purpose of the project is to provide a safe and efficient crossing of the Delaware River at Skinners Falls for cars, trucks, trailers, emergency response vehicles³, bicyclists, and pedestrians.

¹ PennDOT, 2020. Publication 319, Needs Study Handbook.

² U.S Department of Transportation, FHWA and FTA, 2003. Guidance on Purpose and Need.

³ Emergency response vehicles are vehicles that support ambulance service, fire/rescue service, and law enforcement.

May 2022 Agreement: E02445
MPMS: 9983

Needs

1. The Skinners Falls Bridge is currently closed to traffic due to its condition, which limits efficient access for residents, businesses, and recreational users.

The Skinners Falls Bridge has deteriorated such that it is currently closed to all traffic. A 2020 bridge inspection identified that the deck and superstructure are in poor condition and the substructure is in critical condition. Specifically, the transverse timber deck immediately beneath the running boards shows severe deterioration; the stone masonry abutment on the New York side shows continued movement and separation of stones; and the steel truss members, especially in the area of the pinned connections, are in poor condition. When the Skinners Falls Bridge was originally constructed in 1902, the maximum load capacity was nine tons⁴. In 2007, the weight posting was reduced to seven tons. Then, in 2013, the weight posting was further reduced to four tons. In 2016, "headache bars" were installed to restrict vehicles over 8.5 feet tall as a secondary means of deterring vehicles over the posted weight limit from using the bridge.

Traffic counts conducted between 2002 and 2018 indicate approximately 388 vehicles utilized the Skinners Falls Bridge daily. This demonstrates a low but consistent usage of the bridge crossing. Current alternate routes to travel between points directly on opposite sides of the Skinners Falls Bridge generally result in use of River Road/SR 1004/SR 1017⁵ in Pennsylvania, NY 97 in New York, and then either the Damascus-Cochecton Bridge to the north or the Narrowsburg Bridge to the south. The northern route that utilizes the Damascus-Cochecton Bridge is approximately 6.6 miles and results in an average increase in travel time of about 12 minutes. The southern route that utilizes the Narrowsburg Bridge is approximately 11.6 miles and results in an average increase in travel time of about 20 minutes. In a recent public survey, approximately 86% of respondents said the bridge closure has increased the time required to reach their destinations.

There are economic generators on both sides of the river. An operational bridge is needed for local commerce:

- Per the results of the public survey, 61% of respondents used the bridge daily or a few times a week when it was open. Survey respondents noted the majority of trips they made across the bridge were related to commerce, which included commuting to work, daily errands, and deliveries.
- Approximately 69% of survey respondents said they are less apt to shop locally or visit an attraction because those destinations are harder to access due to the bridge closure.
- A local farmer noted that the Skinners Falls Bridge was the primary and safest route for transporting his livestock, up to ten cattle in a gooseneck trailer, to market. A fully loaded trailer may weigh up to ten tons. These trips, up to several times per month, are seasonal in nature. The alternative route involves sharp turns, narrow lanes, and longer distances.
- Lander's River Trips is a New York business in the northeast quadrant of the Skinners Falls Bridge. The business entails kayak, raft, and inner tube rentals; parking; a campground; and a snack shop. The owner reported that many of the campers would cross the bridge to access businesses in Milanville, PA.
- Lothian Bed and Breakfast/Lou's Tubes in New York operates in the southeast quadrant of the Skinners Falls Bridge. The business provides tube rentals, lodging, and an antique shop. The Lothians also own a restored, former church in Milanville, PA. This facility is rented for weddings with the bridal party returning

https://www.penndot.gov/ProjectAndPrograms/PostedBondedRoadway/Pages/fag.aspx.

⁴ The original maximum load capacity was determined through an in-depth inspection of the structure components, materials testing, and structural analysis modelling conducted in 2013.

⁵ River Road is posted for ten tons. The roadway posting is in place to reduce excess damage and subsequent excess maintenance and repair caused by heavy truck loads. The River Road posting does not mean the road is unsafe for or cannot physically accommodate heavy trucks, rather it is a mechanism that requires haulers to be financially responsible for excess maintenance on the roadways they use through bonding, permits, or agreements. In addition, emergency vehicles, school buses, and others traveling to or from residences, commercial establishments or farms along the posted roadway are exempt from the state's bonding weight limits. In contrast, bridges are weight-posted independently of roadways. Regarding the Skinners Falls Bridge, the weight postings were related to a critical safety concern for the structural integrity of the bridge. Therefore, a weight posting on River Road does not necessitate a weight limit on a connecting bridge. Thus, the Skinners Falls Bridge Project limits include logical termini and have independent utility (i.e., the project would be useable and reasonable even if no additional transportation improvements in the area are made). For more information on PennDOT's posting and bonding policy, please visit:

May 2022 Agreement: E02445
MPMS: 9983

to the B&B on the New York side for the reception. Furthermore, the Lothians would utilize the bridge to aid tubing customers on the Pennsylvania side who call for assistance. The Skinners Falls Bridge provides the most direct and efficient route for the Lothians, as owners and operators of the business, as well as their customers.

- The Milanville General Store is a business on the Pennsylvania side of the bridge. The store provides gas, groceries, camping items, gifts, baked goods, and made-to-order food items. Customers of Lander's Rivers Trips, Lou's Tubes, and the Lothian B&B frequently shop at the Milanville General Store and would use the Skinners Falls Bridge as their primary route to Milanville.
- Bill Case Polaris Sales & Service located in Beach Lake, PA noted the Skinners Falls Bridge was the most efficient and easy route when making some deliveries between their New York and Pennsylvania customers.

Available historic traffic records show that vehicles in excess of ten tons used the bridge. Every traffic count completed by PennDOT since 1998 has identified vehicles over ten tons (in excess of the original capacity of the bridge) using the Skinners Falls Bridge, with vehicles possibly in excess of 40 tons recorded crossing the bridge despite the weight posting and the headache bars, which were often vandalized to allow larger vehicles to cross. Usage of the bridge by overweight vehicles demonstrates a desire by owners of vehicles over ten tons to cross at this location.

Additionally, a Joint Position Statement was issued on March 4, 2020 by representatives from local agencies and organizations, including Damascus Township, Upper Delaware Council, Chamber of the Northern Poconos, Upper Delaware Scenic and Recreational River, Town of Cochecton, Lake Huntington Fire Department, Upper Delaware Scenic Byway Committee, and Wayne County Planning Commission. The Joint Position Statement asserted the Skinners Falls Bridge is needed to provide emergency response, support the local economy, and connect the adjacent Pennsylvania and New York communities.

2. River rescue is negatively affected by the absence of a functional bridge in the vicinity of Skinners Falls.

Skinners Falls is located downstream of the Skinners Falls Bridge. It is a 100-yard-long stretch of rapids that is a popular recreation attraction. Water rescue calls are common in this area. The NPS has reported that, since May 2017, there have been 151 major incidents which have been responded to from their Milanville, PA Ranger Station requiring use of the Skinners Falls Bridge as well as the adjacent Skinners Falls river access location in New York. The NPS is the primary responder for all river emergencies but is assisted by the surrounding fire departments of both states. Rescue operations depend on access to both sides of the river. During an emergency, the location of the victim and best access point can be unclear. Access to the river is generally poor from the New York side: NY 97 is far from the river, the terrain is steeper, and there are railroad tracks between NY 97 and the river. Furthermore, Milanville, PA is utilized as a landing zone for "life flight" helicopters for emergencies and emergency personnel of both states if critical emergency medical care is required following a river rescue. It is vital that rescue personnel and equipment from both Pennsylvania and New York, including boats and trailers, have quick and efficient access to both sides of the river near Skinners Falls. NPS river response vehicles weigh approximately 4.5 tons (vehicle ~3.5 tons, boat and trailer ~one ton).

3. Fire and medical emergency response are delayed due to the lack of a crossing at Skinners Falls.

There are currently limited river crossings between Pennsylvania and New York. Emergency service providers on both sides of the river depend on each other for mutual aid. Lake Huntington Volunteer Fire Department (LHVFD) and Narrowsburg Fire Department (NFD) stated they each respond to approximately 12 mutual aid calls per year that require them to cross into Pennsylvania.

The LHVFD is the closest fire company to the Skinners Falls Bridge at approximately four miles away. Although the LHVFD is located in New York, it provides service to the Milanville, PA area through a mutual aid agreement and is usually the first fire department to arrive on the scene of emergencies in the Milanville area. The LHVFD stressed the need for a bridge over the Delaware River near Skinners Falls that can

Agreement: E02445 May 2022

MPMS: 9983

handle the weight and size of firefighting apparatuses. According to the LHVFD, the inability to cross the Skinners Falls Bridge increases their response time. The LHVFD previously used the Skinners Falls Bridge in accordance with the weight postings. For an incident in Milanville, firefighters would have crossed the bridge in a light-duty truck or car and be waiting to meet the firefighting apparatus once it arrived via the detour route. Equipment upgrades have prevented the use of the bridge by firefighting apparatuses in the past decades as the newer LHVFD firefighting apparatuses weighed more and the bridge's weight posting continued to be limited.

The NFD is located in Narrowsburg, NY, south of the Skinners Falls Bridge. NFD also provides mutual aid to Pennsylvania, including Milanville. The NFD has used the Skinners Falls Bridge for emergency response consistent with the applicable weight postings, including their rescue truck and mini pumper truck with a gross vehicle weight of 8.5 tons.

The Equinunk Volunteer Fire Company (EVFC), the primary responder in Pennsylvania, has a 30-minute response time to the Milanville, PA area. EVFC stated that access to withdraw water for firefighting is not currently available on the Milanville side of the Skinners Falls Bridge. Water is primarily sourced from the New York side of the Delaware River, and multiple fill ups are often required for fire calls.

As mentioned above in Need 2, Milanville, PA is utilized as a landing location for "life flight" helicopters. Persons requiring emergency medical air transport may originate in New York. A crossing at Skinners Falls Bridge was the most efficient route to access the helicopter landing zone.

Emergency response vehicles for local responders in the area range between 1.5 and 31 tons. Standard cars and light-duty trucks weigh approximately 1.5-3 tons. Ambulances generally weigh 5-7 tons. Fire tankers and fire engines weigh 15-31 tons. Brushfire trucks and other firefighting apparatuses range between six and 15 tons. Fire tankers and fire engines weigh 15-31 tons.

4. The Skinners Falls Bridge does not provide adequate accommodations for pedestrians, bicyclists, and recreational users in the area.

The Skinners Falls Bridge is located within the Upper Delaware Scenic and Recreational River corridor. This section of river protected under the Wild and Scenic Rivers Act and managed by the NPS saw an annual average of 241,308 recreation visitors throughout its 73.4-mile length between 2015 and 2020. The Skinners Falls public river access point is on the New York side in the southeast quadrant of the bridge and offers a non-motorized boat launch and parking area. During the same period (2015-2020), this access point saw an annual average of 10,696 vehicles. From 2008 to 2012 (prior to the 2013 four-ton weight restriction), an annual average of 23,685 vehicles entered the Skinners Falls access point. In addition, a private campground is located in the northeast quadrant of the bridge (Lander's River Trips). The Skinners Falls Bridge, in its current condition, does not provide access across the river for recreational vehicles and trailers for recreational boating, fishing, camping, and shopping. As a point of reference, a small tow behind camper may weigh approximately 1.4 tons, and a large fifth wheel style camper may weigh approximately 9.5 tons. Assuming a personal truck weighs approximately three tons, the combined truck and camper weight would be 4.4 and 12.5 tons, respectively.

The public survey included questions to better understand multi-modal needs in the study area. There were 278 respondents to the survey with 51 indicating they rode a bicycle and 93 indicating they walked over the bridge when it was open. Additionally, 11 indicated they drove an RV over the bridge and 29 indicated they drove a car or truck with a trailer in tow. When asked what type of access is needed to meet local needs, approximately 80% of survey respondents indicated bicycle or pedestrian access to the bridge is needed.

With the bridge currently closed, pedestrian and bicycle access is not provided. The detour route utilizing the nearest open bridge over the Delaware River is 6.6 miles long, which is a significant distance for a bike/ped user. The bridge is a single-lane structure with timber decking and running boards in line with a vehicle's wheel path. The effect is such that a vehicle crossing the bridge, when it was open, was restricted to the center of the lane where the running boards are located. This configuration is problematic for bicyclists or pedestrians who were attempting to cross the bridge: a vehicle may have entered the bridge from either direction and the driver could not shift their lane position to one side in order to share the lane with the bike/ped user. Further, there are no other bike/ped accommodations on the bridge, such as a sidewalk, shared lane, or bike lane.

Appendix D: Legislative Process

Dear Friend,

This brochure includes a brief description of the legislative process and gives an overview of how a bill becomes a law.



Knowledgeable and informed voters are essential to our democracy. By following the news, knowing the issues and contacting your elected representatives, you can make a significant contribution to the legislative process.

As your elected representative in the New York State Assembly, I welcome your comments and suggestions. We have been entrusted with a great legacy – representative government. I hope you will take advantage of the many ways in which you can be an active participant in your state government.

Sincerely,

Carl E. Heastie Speaker of the Assembly

District Office:

250 Broadway, Suite 2301 New York, NY 10007 212-312-1400

Albany Office:

Room 932, LOB Albany, NY 12248 518-455-3791

speaker@nyassembly.gov www.nyassembly.gov

The Legislative Process and You





Your **State Legislature**

In New York State, there are three branches of government: the legislative, comprised of the Senate and Assembly; the executive, headed by the governor; and the judicial, comprised of the courts. This brochure focuses on the legislative branch and examines the process through which a bill becomes a law.

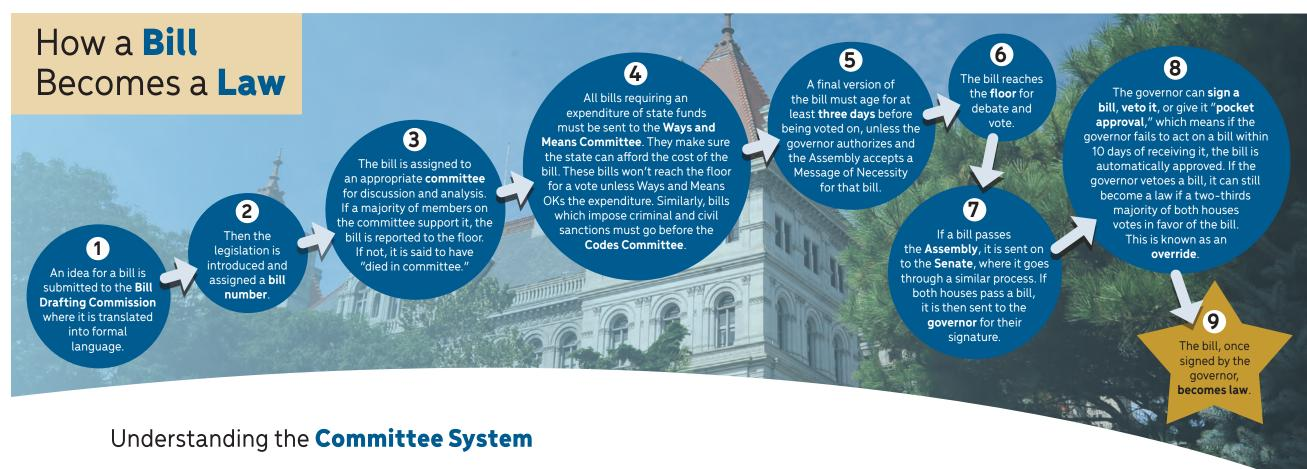
The Assembly, with its 150 members, and the Senate, with its 63 members, make up the New York State Legislature. Members of both houses are up for election every two years.

In the Assembly, the member presiding over the legislative session is known as the Speaker. The Speaker is elected for a two-year term by their colleagues. In the Senate, the lieutenant governor presides, but the Senate Majority Leader is the person whose work most closely parallels that of the Speaker of the Assembly. Both the Speaker and the Majority Leader have the power to create committees and appoint legislators to serve on those committees.

Each legislative session begins on the first Wednesday after the first Monday of the new year. The Legislature attends session in Albany until its business for that year is concluded. While session usually ends in June, legislators can be called back to Albany for special legislative sessions, formal meetings, committee work or public hearings year-round.

At the heart of the legislative process is the means by which a bill becomes a law. The diagram on the inside of this brochure shows the key steps of that process. Ideas for bills come from many sources, not just from government agencies or officials. In fact, if you have an idea for a law, you can call your representative and discuss it with them.





Committees are an essential part of the state Legislature, and both houses use the committee system to accomplish work. You can think of the committee system as a screening process during which smaller groups of legislators closely scrutinize bills. The committees analyze the merits of the legislation, hold hearings for public input and vote on whether it should be advanced for a vote on the Assembly floor.

Within the committees are subcommittees, which are established to study specific aspects of larger issues being reviewed by the full committee.

Bills are assigned to committees based on the subject they address. For example, a bill that affects senior citizens would be sent to the Aging Committee, while a bill affecting consumers would go to the Consumer Affairs and Protection Committee.

Each member of the Assembly is appointed to serve on three to five committees.

Committees meet regularly to discuss the bills referred to them. Meetings are broadcast for public viewing if you wish to see how the process works. Legislative sessions, where the bills are voted on and debated by the entire house, are also broadcast for public viewing. Visit nyassembly.gov/av to watch a livestream of proceedings or search and view archived footage.

To find out when a particular committee will meet, what's on its agenda or when the Legislature is in session, call the Assembly's Public Information Office at 518-455-4218 or connect online at nyassembly.gov/PIO.

How to **Participate**

You can be an active participant in the process and help pass or defeat legislation by sharing your opinions and positions with legislators.

If you want to advocate for or against a bill, it's good to start by knowing the official bill number and its sponsor. That information is helpful when communicating with legislators and makes it easier to track the bill's progress. You can search for information about a specific bill with the Assembly's online bill search feature at nyassembly.gov/leg.

Next, contact your assemblymember to share your position. Legislators want to hear from the people in their district. When a bill is assigned to a committee, you can also contact the committee chair and others on the committee.

Make your final campaign for or against a bill just before it comes up for a vote on the Assembly floor. Even one constituent letter, email or call on a bill could impact a legislator's vote.

If a bill passes the Assembly and is sent to the Senate, you will be able to go through the same process there. If it passes both houses, the bill goes before the governor, who will either sign it into law or veto it. The governor's action can also be influenced by your calls and letters.

Remember, the best way to effect change is to make your views known and be persistent.

Appendix E: Conceptual Alignment Impact Tables

PEL Alternatives Analysis Matrix- Page 1 Skinners Falls Bridge over the Delaware River

	Engineering Data			Wetlan	d/Watercourses	Floodway/Floodplain		
Alternatives	Bridge Length (ft)	New Roadway/Roadway Improvement (Length in ft)	Total improvements (Roadway and Structure)	Wetland Impacts	Watercourse impacts	Floodplain Impacts	Floodway impacts	
No Build (Do Nothing, Removal/Demolition, Removal/Relocation and Reuse)	N/A	None	None	No Impacts	Temporary causeways	Temporary causeways	Temporary causeways	
Traditional Rehabilitation 4-, 7-, 10 Ton	466	None	466	No Impacts	Repair/replace substructures/riprap and temporary causeways	Repair/replace substructures/riprap and temporary causeways	Repair/replace substructures/riprap and temporary causeways	
Non-SOI Compliant Rehabilitation	466	1172	1638	No Impacts	New piers/riprap and temporary causeways	New piers/riprap and temporary causeways	New piers/riprap and temporary causeways fill for approaches	
Alignment 1 Online replacement	482	1172	1654	I New piers/riprap and temporary I		New piers/riprap and temporary causeways, some fill for approaches	New piers/riprap and temporary causeways, some fill for approaches	
Online replacement	570	913	1483	No Impacts	New piers/riprap and temporary causeways	New piers/riprap and temporary causeways	New piers/riprap and temporary causeways	
Alignment 3A North At Grade Crossing	540	3025	3565	No Impacts	New piers/riprap and temporary causeways Crossing of UNT to Calkins Ck	New piers/riprap and temporary causeways fill for approaches	New piers/riprap and temporary causeways fill for approaches	
Alignment 3B North over Railroad	1265	1670	2935	No Impacts	New piers/riprap and temporary causeways Crossing of UNT to Calkins Ck, highest impacts	New piers/riprap and temporary causeways, extensive fill for approaches, high floodplain impact	New piers/riprap and temporary causeways, extensive fill for approaches	
Alignment 4 South Shift	464	1230	1694	No Impacts	New piers/riprap and temporary causeways	New piers/riprap and temporary causeways some fill for approaches	Yes-New piers/riprap and temporary causeways, low floodway impact	
Alignment 5 Downstream Replacement	556	2590	3146	No Impacts	New piers/riprap and temporary causeways Crossing of UNT to Delaware River	New piers/riprap and temporary causeways, extensive fill for approaches, low floodplain impact	New piers/riprap and temporary causeways, extensive fill for approaches, high floodway impact	

Note: Impacts were assessed using conceptual level engineering with secondary source resource information.

Note: The Non-SOI Compliant Rehabilitation Alternative is based on the conceptual design of the Alignment 1 Online Replacement superstructure however the length will match the existing trusses.

PEL Alternatives Analysis Matrix- Page 2 Skinners Falls Bridge over the Delaware River

Skinners Falls Bridge over the Delaware River Natural Heritage Areas Section 106 Resources Agricultural Resources Parks and Recreation areas Visual										Visual
		Natural Heritage Areas		Section 106	Resources	Agricultura	i kesources	Park	s and Recreation areas	visuai
Alternatives	Natural Heritage Area (PA) - Milanville Riverwash supporting landscape	NHP Significant Natural Community Occurrence	Natural Heritage Community (NYSDEC) - Skinners Falls Shoreline Outcrop Buffer Area	Anticipated Effect on Milanville Historic District	Anticipated Effect on Skinners Falls Bridge	Prime and Statewide important farmland soils	Productive Agricultural Land	NYSCEC Boat Launch	NPS Upper Delaware Scenic and Recreational River	Visual Impacts
No Build (Do Nothing, Removal/Demolition, Removal/Relocation and Reuse)	Potential Impact	None	Potential Impact	Adverse Effect Anticipated- SFB is a contributing resource	Adverse Effect Anticipated- Deterioration of existing bridge and demolition of existing bridge. Removal has potential for no Adverse Effect	Yes	No	No	Yes-Temporary- causeways to remove bridge	Yes-Changes to visual landscape
Traditional Rehabilitation 4-, 7-, 10 Ton	Potential Impact	None	Potential Impact	Potential for No Adverse Effect	Potential for No Adverse Effect	Yes	No	No	Yes-Temporary and permanent impacts- rehabilitation of bridge	No
Non-SOI Compliant Rehabilitation	Potential Impact	None	Potential Impact	Adverse Effect Anticipated-SFB is a contributing resource, minimized fill along existing roadway	Adverse Effect Anticipated- Demolition of existing bridge	Yes	No	Yes- fill slopes	Yes-Temporary and permanent impacts- new bridge and demolition of existing bridge	Yes-Changes to visual landscape
Alignment 1 Online replacement	Potential Impact	None	Potential Impact	Adverse Effect Anticipated-SFB is a contributing resource, minimized fill along existing roadway	Adverse Effect Anticipated- Demolition of existing bridge	Yes	No	Yes- fill slopes	Yes-Temporary and permanent impacts- new bridge and demolition of existing bridge	Yes-Changes to visual landscape
Alignment 2 North Shift	Potential Impact	None	Potential Impact	Adverse Effect anticipated-SFB is a contributing resource, new intersection and associated fill	Adverse Effect Anticipated- Demolition of existing bridge	Yes	No	Yes- fill slopes	Yes-Temporary and permanent impacts- new bridge and demolition of existing bridge	Yes-Changes to visual landscape
Alignment 3A North At Grade Crossing	Potential Impact	None	Potential Impact	Adverse Effect Anticipated-SFB is a contributing resource, new intersection and associated fill	Adverse Effect Anticipated- Demolition of existing bridge	Yes	No	No	Yes-Temporary and permanent impacts- new bridge and demolition of existing bridge	Yes-Changes to visual landscape
Alignment 3B North over Railroad	Potential Impact	None	Potential Impact	Adverse Effect Anticipated-SFB is a contributing resource, minimal impacts to roadway	Adverse Effect Anticipated- Demolition of existing bridge	Yes- Productive ag is on Prime farmland soils	Yes- ALCAB potential	No	Yes-Temporary and permanent impacts- new bridge and demolition of existing bridge	Yes-Changes to visual landscape
Alignment 4 South Shift	Potential Impact	None	Potential Impact	Adverse Effect Anticipated-SFB is a contributing resource, minimized fill and impacts to historic district	Adverse Effect Anticipated- Demolition of existing bridge	Yes	No	Yes- fill slopes	Yes-Temporary and permanent impacts- new bridge and demolition of existing bridge	Yes-Changes to visual landscape
Alignment 5 Downstream Replacement	Potential Impact	Yes- Riverside Ice meadow	Potential Impact	Adverse Effect Anticipated-SFB is a contributing resource, avoids roadway impacts	Adverse Effect Anticipated- Demolition of existing bridge	Yes	No	No	Yes-Temporary and permanent impacts- new bridge and demolition of existing bridge	Yes-Changes to visual landscape
Note: Impacts were assessed using conceptual level engineering with secondary source resource information.										

PEL Alternatives Analysis Matrix- Page 3 Skinners Falls Bridge over the Delaware River

	Right-of-Way*						
Alternatives	Commercial parcel impacts	Residential parcel impacts	ROW Impacts (acres)	ROW Impact (parcels)			
No Build (Do Nothing, Removal/Demolition, Removal/Relocation and Reuse)	None	None	None	None			
Traditional Rehabilitation 4-, 7-, 10 Ton	None	None	None	None			
Non-SOI Compliant Rehabilitation	Low	Low PA side adjacent to approach	2.08	8			
Alignment 1 Online replacement	Low	Low PA side adjacent to approach	2.08	8			
Alignment 2 North Shift	Low	Moderate PA side for new approach	2.38	8			
Alignment 3A North At Grade Crossing	High	Moderate PA side adjacent to approach	6.73	18			
Alignment 3B North over Railroad	High	Low fill slopes and driveway access	5.24	12			
Alignment 4 South Shift	Low	Moderate PA side adjacent to approach	2.49	9			
Alignment 5 Downstream Replacement	High	High Impacts to both PA and NY parcels	5.95	11			
Note: Impacts were assessed using conceptual level engineering with secondary source resource information.							
*No commercial or residential displacements anticipated							